





# Safe Routes to School

FY 2024 Annual Report & FY 2025 Work Plan




# **About Safe Routes to School**

Safe Routes to School (SRTS) is the City's program to make it easier, safer, and more enjoyable for students to walk and bike to school.

Alexandria provides an ideal environment for walking and bicycling since so many families live close to their neighborhood elementary schools. The City has been promoting walking and biking to school through infrastructure improvements, education, and encouragement since 2003.

FY 2023
Annual
Report

By starting with children and the trip to school, communities become safe places for everyone to walk and bike.



# Safe Routes to School Program Budget


Note: Budget is not inclusive of standalone CIP projects.

#### **FY 2025 Approved Capital Improvement Program:**

Non-Motorized Transportation

	FY 2025	FY 2026	FY 2027	FY 2028	FY 2029
City Funding	\$419,200	\$431,800	\$500,000	\$515,000	\$630,000
State/ Federal Grants	\$1,000,000	\$870,935	_	_	_
Total CIP	\$1,419,200	\$1,302,735	\$500,000	\$515,000	\$630,000

### FY 2024 At-A-Glance





5

speed cameras installed in school zones



22

new, upgraded, or enhanced crossings within walking distance of schools



84

new Walk Audit recommendations for 5 schools



40+

improvements installed near schools

## FY 2024 Project Highlights




# School Zone Updates


Completed audit and removal of outdated 25 mph school zone signs. Project to install new signs for new and updated school zones is underway.

#### William Ramsay SRTS Project

Designed sidewalk and crossing improvements, like raised and diagonal crosswalks.

Implementation is expected to be complete by September 2024.



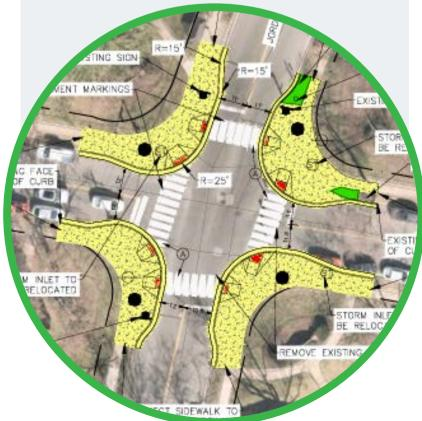


#### Spot Improvements

Installed spot
improvements near
George Washington
Middle School,
Commonwealth Academy,
and Mount Vernon
Community School.

# Crossing Improvements Near Schools

Awarded \$1.8 million grant to design and construct crossing improvements at 6 intersections near 4 ACPS schools.



# Safe Routes to School Annual Work Plan FY 2025

<u>School Speed Cameras</u>: Expand speed cameras program in school zones with five new cameras; continue to evaluate program impact

<u>Crossing Improvements Near Schools</u>: Start design of crossing improvements and continued outreach with community

<u>Sanger Avenue Corridor Improvements</u>: Pursue corridor safety improvements on Sanger Avenue between North Van Dorn Street and North Beauregard Street

William Ramsay Elementary SRTS Project: Complete construction of walk audit recommendations to improve safety.

**Spot Improvements:** Install spot improvements near schools as funding is available to improve safety.

## Related Programs

FY 2023
Annual
Report

#### **Complete Streets**

Safe Routes to
School is a key
program within the
Complete Streets
umbrella. The SRTS
program uses
Complete Streets
principles to ensure
streets are designed
and operated for all
ages and abilities.

#### **Vision Zero**

Both Vision Zero and Safe Routes to School are programs to improve safety. While Vision Zero's focus is eliminating fatal and severe crashes, SRTS aims to enhance safety near schools for the purpose of safety in and of itself, but also to encourage students to walk and bike to school.

## Neighborhood Traffic Calming

The City's
Neighborhood Traffic
Calming Program
installs speed
cushions and other
traffic calming
treatments on
residential streets.
Some of these
projects provide
safety benefits near
schools.

#### Resources



Safe Routes to
School Walk Audits



Complete Streets

Design Guidelines



**Complete Streets Policy** 



**Complete Streets Five Year Plan** 



<u>Alexandria</u> <u>Mobility Plan</u>



Vision Zero
Action Plan



Vision Zero Policy





To learn more about what the City of Alexandria is doing to make it easier and safer for students and families to walk and bike to and from school, visit:

https://alexandriava.gov/go/2685