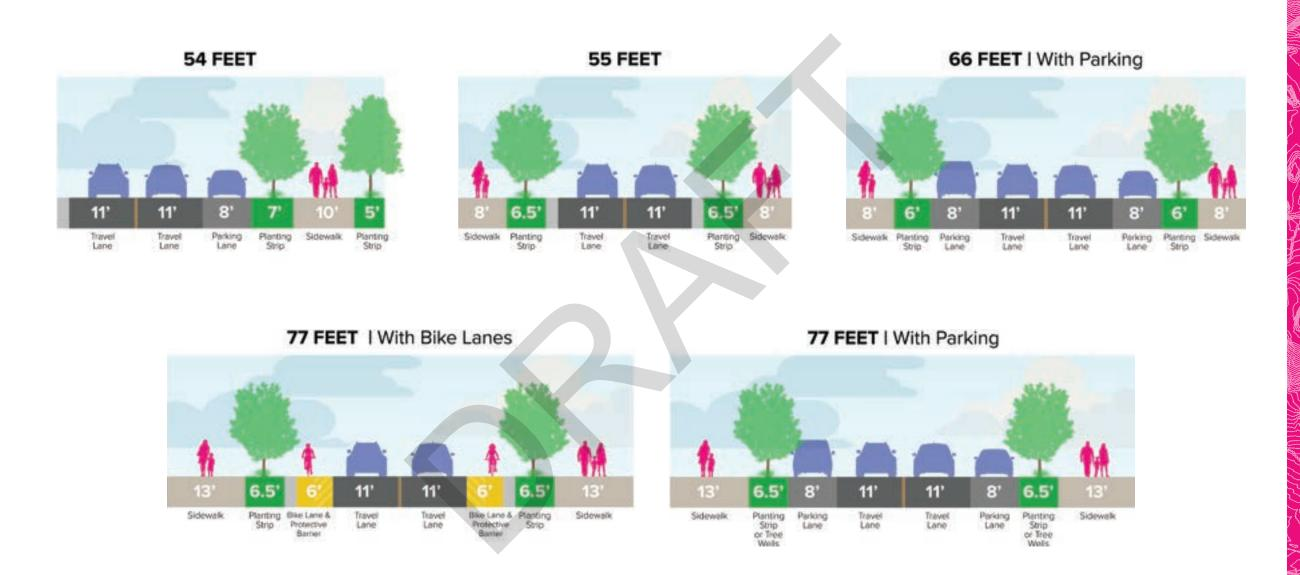


9

Figure 4.4: Street Dimensions + Types



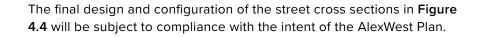




Figure 4.5: Street Dimensions + Types

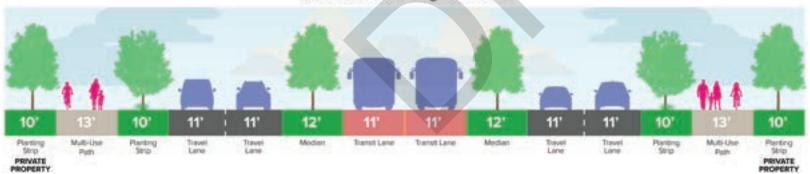
88 FEET | Transit Street A



90 FEET | Transit Street B




136 FEET | Beauregard Transit



The final design and configuration of the street cross sections in **Figure 4.5** will be subject to compliance with the intent of the AlexWest Plan.

Primary Streets



Primary: Applies when a cross section is not specified for a street or portion of a street.

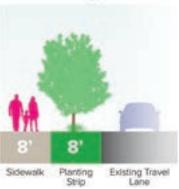
Primary Streets in the Plan Area:

- Duke Street
- Sanger Avenue

King Street

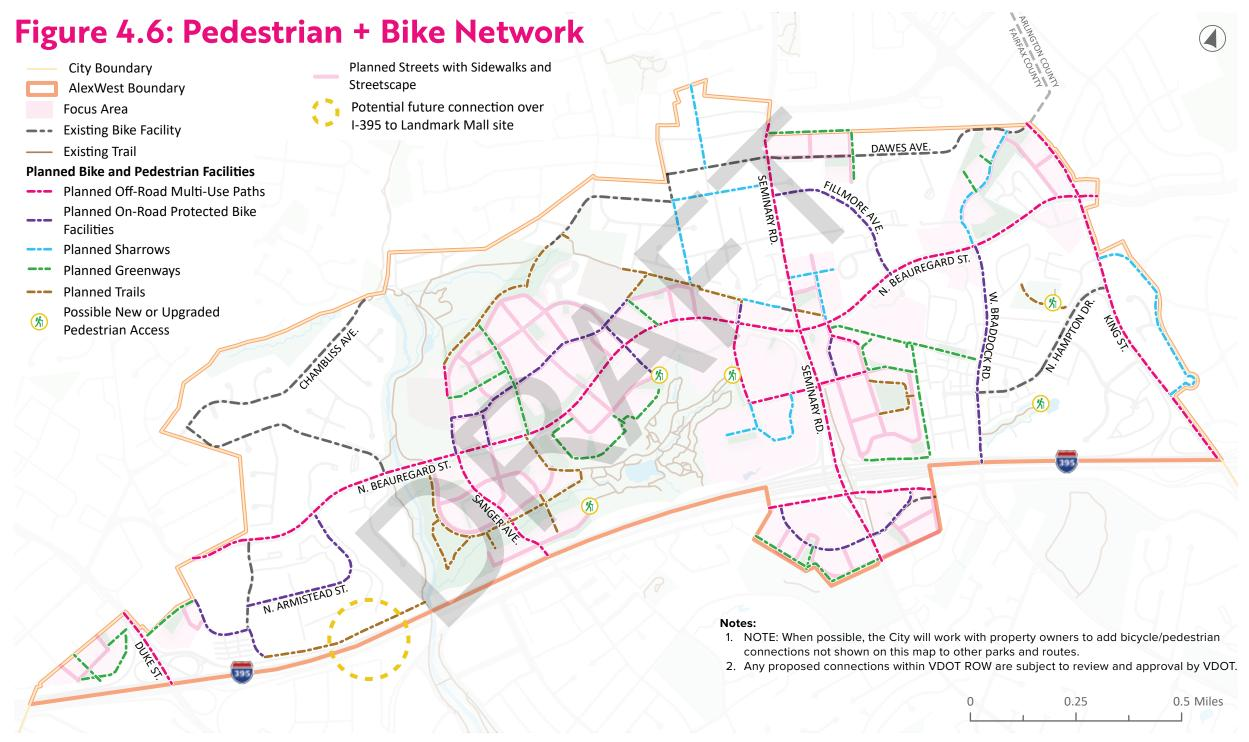
- Seminary Road
- N. Beauregard Street

Secondary Streets



Secondary: Applies when a cross section is not specified for a street or portion of a street and is not designated as a primary street.





96

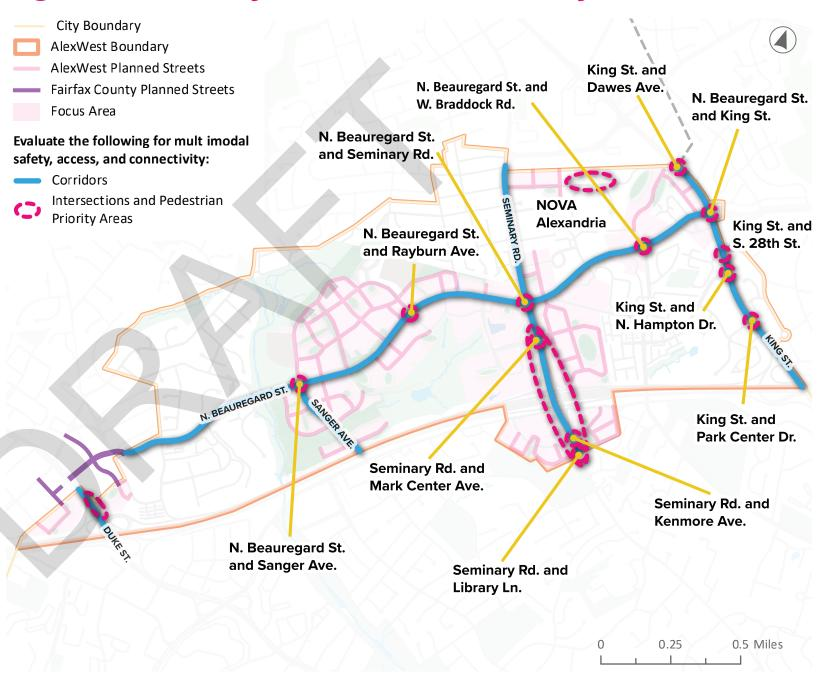
Enhanced Safety for All Users

Several corridors in the Plan area, including certain intersections along King Street, Seminary Road, and Sanger Avenue, among other locations, have been identified for improvements based on collision frequency data, consistent with the City's Vision Zero goal to eliminate fatalities from traffic collisions by 2028.

The locations identified are at high-volume intersections along wide roadways, which are also known as "high crash corridors." The City will work with property owners and other partners to study and address mobility-related issues at the intersections and along the corridors identified in Figure 4.9:

Safety Enhancements Study Areas. In addition, the City will explore options for improving safety and accessibility for all users on Seminary Road, generally from Mark Center Drive to Library Lane.

Figure 4.9: Safety Enhancements Study Areas





The Plan recommends a redesign of the intersection of N. Beauregard Street and Seminary Road to address the intent of the Plan to better accommodate all users, provide safety measures that increase the comfort and visibility of pedestrians and bicyclists, enhance the streetscape, and maintain ease of access for public transit and vehicles to pass through. Elements of these intersection improvements can be seen in **Figure 4.10**: **Seminary Road + North Beauregard Street**. The area on the northeast corner of the intersection may be configured differently as discussed within **Chapter 8**: **Neighborhoods**.

Figure 4.10: Seminary Road + North Beauregard Street



