# Transportation Commission

June 20, 2024 7PM



### Notice

The June 20, 2024 meeting of the Transportation Commission is being held in the City Council Workroom on the second floor of City Hall (301 King Street, Alexandria, Virginia, 22314) and electronically. Members of the Transportation Commission and staff are participating either inperson or from a remote location through video conference call on Zoom. The meeting can be accessed by the public in-person or via Zoom.



### **Commission Members**

- Dan Beattie Environmental Policy Commission
- Leslie Catherwood Resident East
- Casey Kane Traffic and Parking Board, Eisenhower West/Landmark/Van Dorn Advisory Group
- Tim Lovain Resident East with Transportation Expertise
- Jody Manor- Planning Commission
- Jim Maslanka- Resident West
- Melissa McMahon Planning Commission
- Matthew McManus Resident West, DASH Advisory Committee
- John Chapman Council (non-voting)
- Kirk McPike Council (non-voting)



# **Public Comment Period**

Agenda Item 1




### **Public Comment**

- For speakers not discussing items related to the public hearings.
- For virtual attendees:
  - Raise hand or press \*9
  - Mute or unmute press \*6
  - 3 minutes per speaker



#### 3 Minute Timer

#### Announcement will sound automatically when time is up





### Transportation Commission Minutes: May 15, 2024

Agenda Item 2



## Discussion Item: WMATA Better Bus Network Redesign

Agenda Item 3



## Action Item: AlexWest Mobility Recommendations

Agenda Item 4



# Alex West

### Transportation Commission Final Presentation – Draft Plan

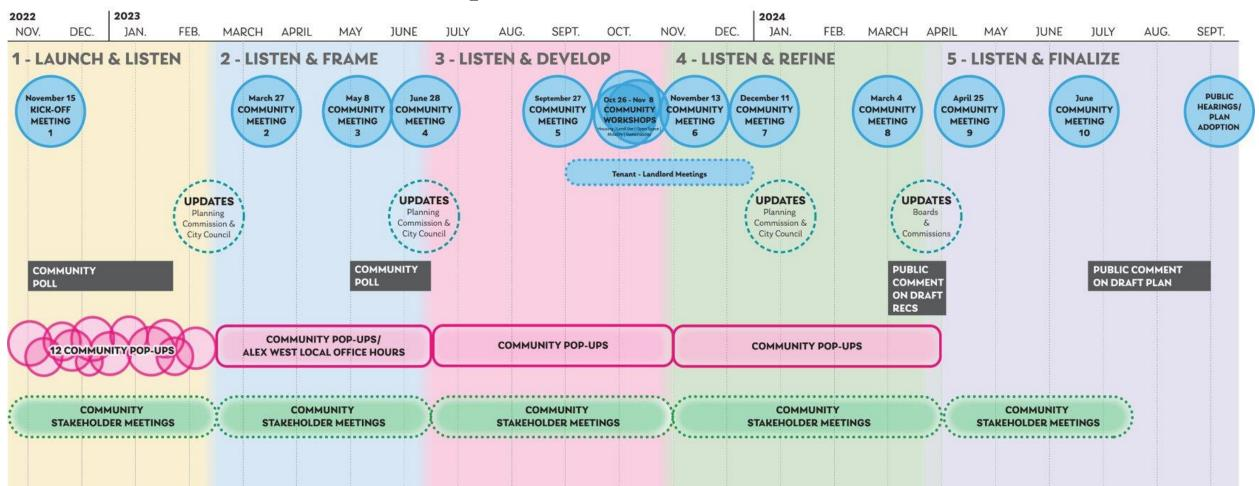




- 1. Recap of Process
- 2. Plan Area + Context
- 3. Final Draft Recommendations
- 4. Next Steps
- 5. Questions + Comments



### **Process Recap**





### Plan Area – Context

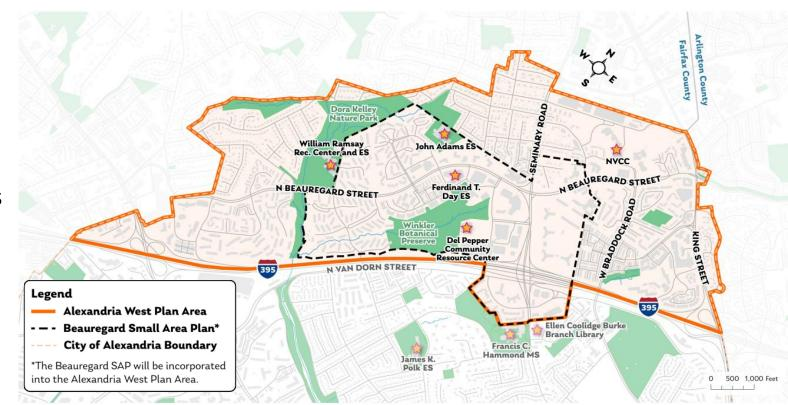
**1,260** Acres - 13% of City

**17%** of City's population

**38%** of City's Market Affordable Units

713 Committed Affordable Units

**132** Acres existing public parks





### Land Use + Housing Strategy

#### **Focus Area**

New development and redevelopment will be prioritized on surface parking and in commercial areas to **minimize displacement** 

# Figure 2.2: Land Use Strategy City Boundary Focus Area Area 2 Area 3

LARMISTEAD ST.

Garden and Greenway Neighborhoods

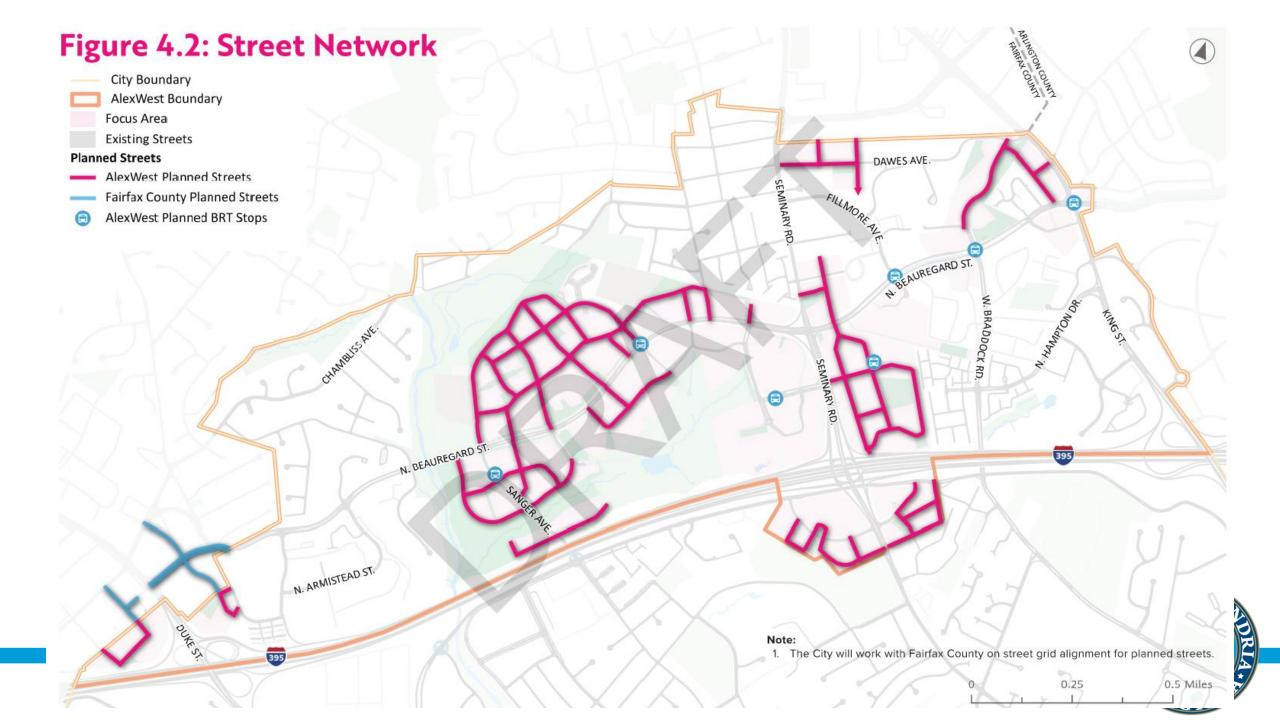
#### Area 2

New development and redevelopment will be subject to criteria established in the Plan

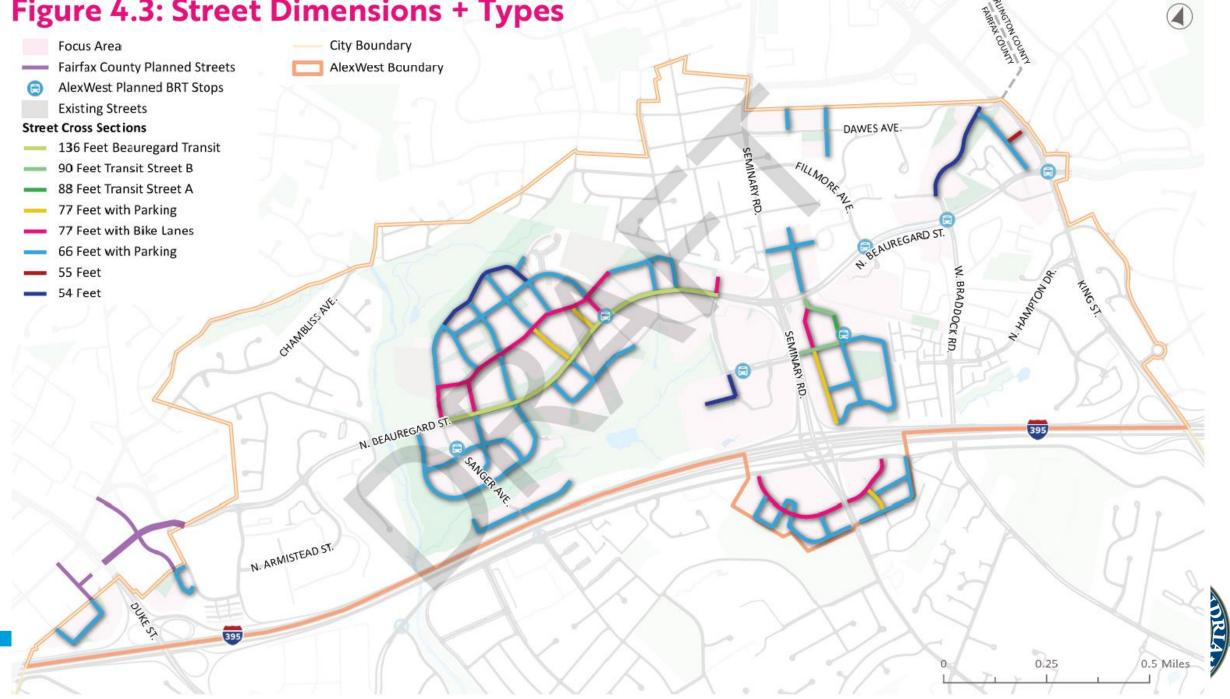
#### Area 3

New development will proceed based on existing City policies

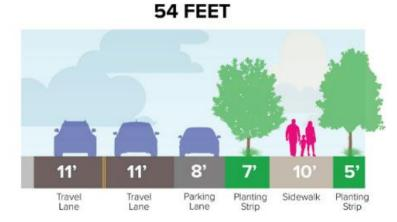




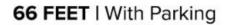
#### **Figure 4.3: Street Dimensions + Types**



#### **Figure 4.4: Street Dimensions + Types**



55 FEET 6.5' 11' 11' 6.5' 8' Planting Sidewalk Sidewalk Planting Travel Travel Strip Lane Lane Strip







#### 77 FEET | With Parking





#### **Figure 4.5: Street Dimensions + Types**



#### 90 FEET | Transit Street B



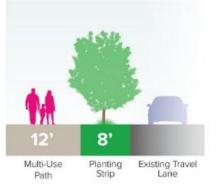




The final design and configuration of the street cross sections in Figure 4.5 will be subject to compliance with the intent of the AlexWest Plan.

PROPERTY

#### **Primary Streets**



Primary: Applies when a cross section is not specified for a street or portion of a street.

#### Primary Streets in the Plan Area:

Duke Street

Sanger Avenue

King Street

PROPERTY

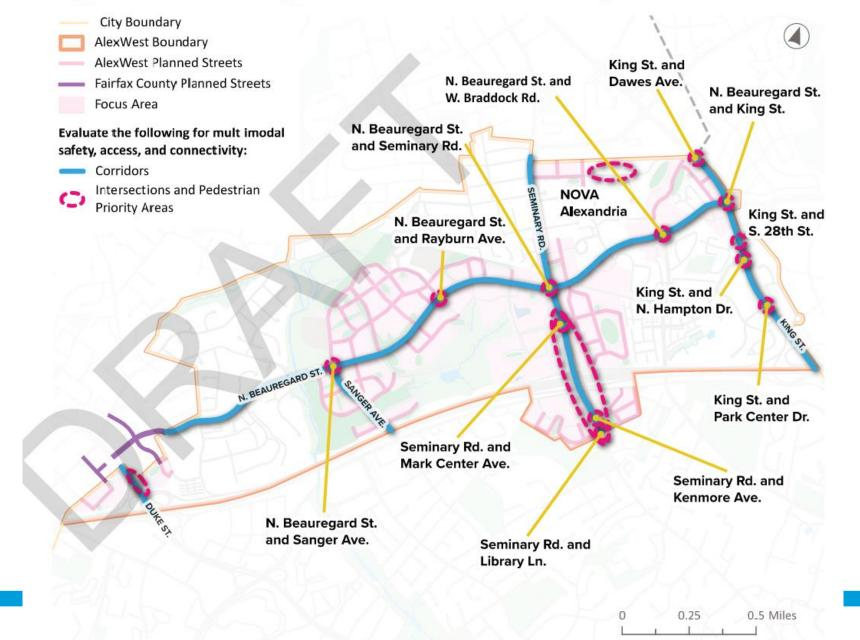
- Seminary Road
- N. Beauregard Street

#### Secondary Streets



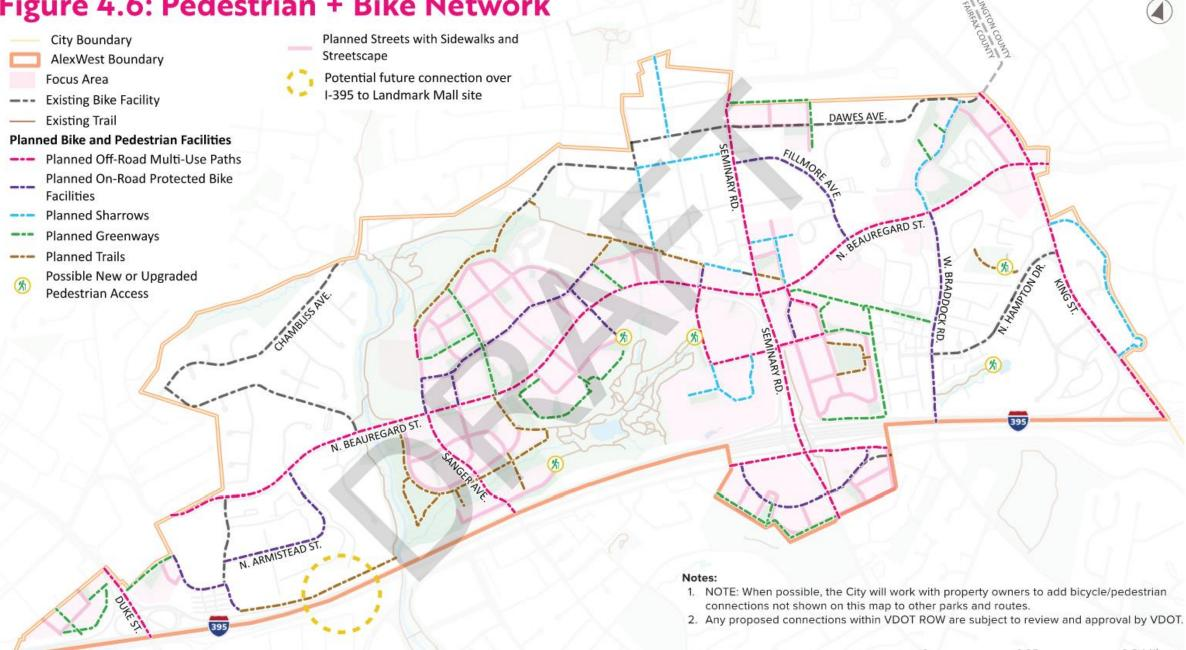
Secondary: Applies when a cross section is not specified for a street or portion of a street and is not designated as a primary street.

#### **Figure 4.9: Safety Enhancements Study Areas**





#### Figure 4.6: Pedestrian + Bike Network

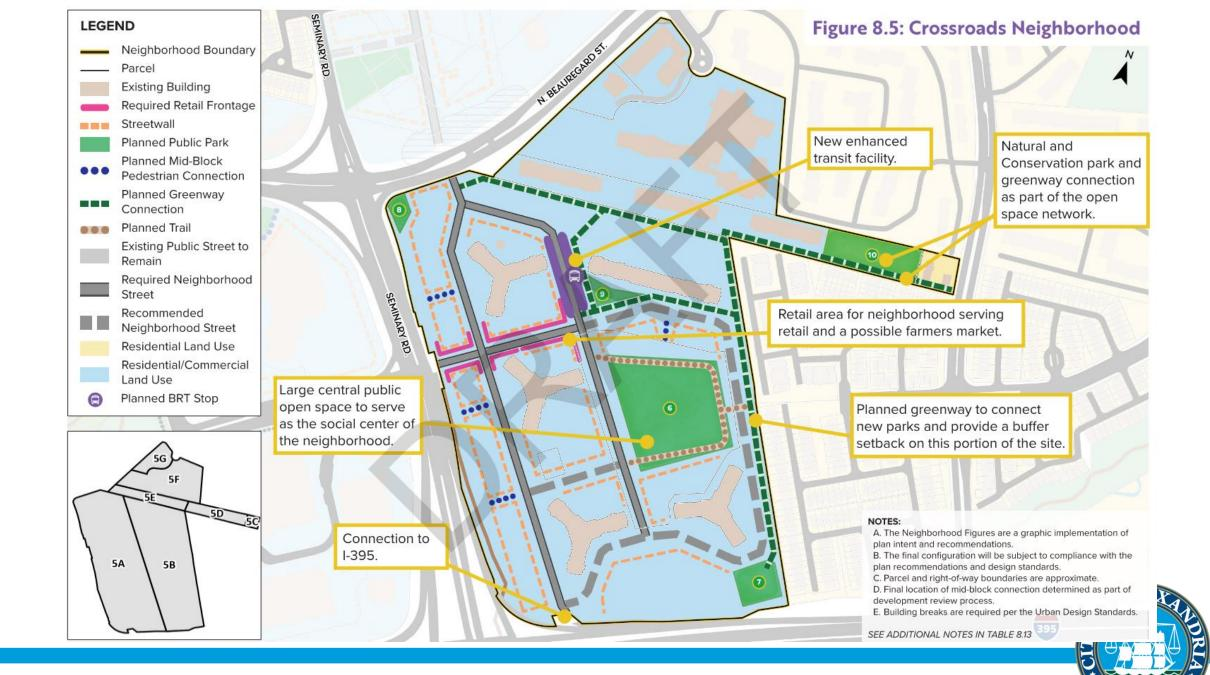


0.25 0.5 Miles

#### Figure 4.10: Seminary Road + North Beauregard Street







### **AlexWest Plan: What's Next**

JUNE 25 Community Meeting #10 Draft Plan + Design Standards

Release

JUNE -SEPT

- Draft Plan Public Comment Period (June 25 – Aug 1)
- Meet with Community Groups and Stakeholders
- Draft Plan Revisions
- Public Hearing Preparation

SEPT PC + CC Public Hearings





### **Questions** + **Discussion**





#### A. General

26. Development will construct the streets, blocks, and connections as generally depicted on Figure 4.2: Street Network as part of development. The location of the streets will be constructed as generally depicted in Figure 4.2, subject to site constraints and compliance with all applicable provisions of the Urban Design Standards.

27. New streets in the Plan area will be constructed and dedicated as public streets, unless locationspecific issues not addressed by the Plan emerge during the development review Process.

28. Street designs will adhere to the Street Cross-Sections as outlined in Figure 4.3: Street Dimensions + Types and in Figure 4.4 and Figure 4.5.

29. The City will work with property owners and other partners to study and address mobility-related issues at the intersections and in the areas identified on Figure 4.9: Safety Enhancements Study Areas



#### **B.** Pedestrian + Bicycle Network

30. Development will provide a network of bike facilities as generally depicted on Figure 4.6: Pedestrian + Bike Network.

31. Development that occurs in Area 2 and Area 3, as depicted on Figure 2.2: Land Use Strategy will implement new pedestrian and bicycle connections that link to the network depicted on Figure 4.6: Pedestrian + Bike Network.

32. Development will ensure and support access to shared mobility options (e.g., Capital Bikeshare, Dockless Scooters, etc.).





#### **B.** Pedestrian + Bicycle Network

33. Curb cuts, garage entrances, and similar functions are prohibited along designated bicycle facilities and along N. Beauregard Street, Seminary Road, Duke Street, and King Street. This does not apply to curb cuts needed for existing streets or those needed for planned streets.

34. When possible, the City will work with property owners to add additional pedestrian and bicycle connections not shown on Figure 4.6: Pedestrian + Bike Network.

35. Development will provide pedestrian connections and crossings, including sidewalks, for all development and internal, non-auto connections within development blocks.





#### C. Safety + Mobility

36. The City and adjacent developers will improve the intersection of Seminary Road and N. Beauregard Street to better accommodate and ensure the safety of all users as generally depicted on Figure 4.10: Seminary Road + North Beauregard Street.

37. The City will explore options for improving safety and accessibility for all users on Seminary Road, from about Mark Center Drive to Library Lane as generally depicted on Figure 4.9: Safety Enhancements Study Areas.





#### D. Transit

38. As part of multimodal transit enhancements, a new bus/transit facility will be established at the location as generally depicted on Figure 8.5: "Crossroads Neighborhood."

39. Development will provide all necessary transit access and amenities to mitigate the impact caused by the development.

40. The City will coordinate with all applicable transit partners to explore improvements to existing transit operations.





# Public Hearing: Charging and Fueling Infrastructure Grant Application

Agenda Item 5



# Charging and Fueling Infrastructure (CFI) Grant Program "Round 2"

- Competitive grant program for installing publicly accessible electric vehicle (EV) charging infrastructure
- \$1.3B available for Round 2
- Project Merit Criteria:
  - Safety
  - Climate Change, Resilience, and Sustainability
  - Equity, Community Engagement, and Justice40
  - CFI Program Vision
- Projects require 20% cost share, which can be met from private project partners (e.g., charging infrastructure manufacturers)



# CFI "Round 2" Grant Program Application

- The City is planning to submit an application to apply publicly accessible charging infrastructure in multiple locations, including parks, libraries, and recreation centers.
- The City is planning to issue a franchise agreement for a vendor to install publicly accessible chargers at no cost to the City. Any grant funding may be applied to that franchise, with the vendor providing the 20% cost share.



• That the Transportation Commission provide a letter of endorsement to City Council for an application to Round 2 of the Charging and Fueling Infrastructure Grant Program.



# Public Hearing: SMART SCALE Grant

Agenda Item 5



### **Scoring Criteria**



### **Previous Awards**



### **Project 1: King Street-Bradlee Safety and Mobility Enhancements**



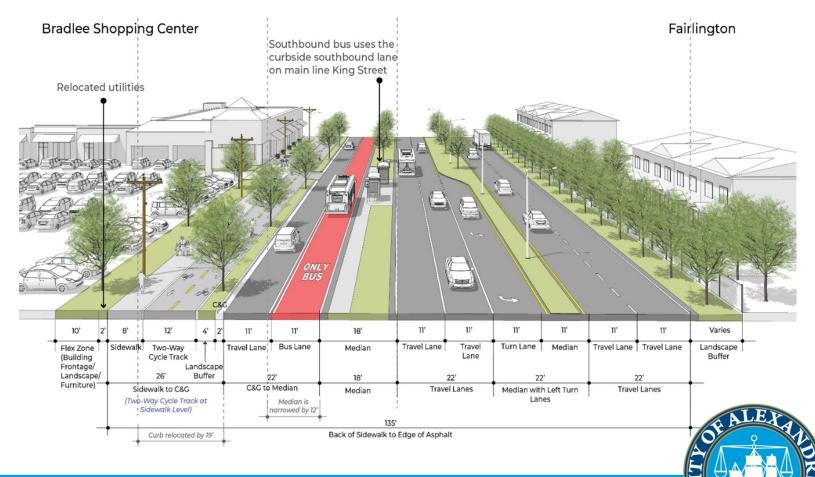
Two-way cycle track and widened sidewalk meet Alexandria Mobility Plan goals and improve safety



One-way traffic and dedicated bus lane in access road improve bus reliability and vehicular safety



Up to \$20 million



#### Project 2: Eisenhower Avenue and Van Dorn Street Improvements



38

#### **Project 3: Duke Street and Route 1 Intersection Improvements**



## Shirlington Rotary/South Glebe



# Summary of *Maximum* Funding Requests



## **Next Steps**



#### Recommendation

That the Transportation Commission endorse a letter to City Council in support of the FY 2030 – FY 2031 SMART SCALE applications and in support of the joint application with Northern Virginia Transportation Authority (NVTA) and Arlington County for the Shirlington Rotary.



# Public Hearing: Safe Streets and Roads for All Grant

Agenda Item 6



44

## **Public Hearing: USDOT Smart Grant**

Agenda Item 7



# Public Hearing: Transportation Long Range Plan Scoring Finalization

Agenda Item 8



## **Commissioner Updates**

Agenda Item #8



47

## **Commission Members**

- Dan Beattie Environmental Policy Commission
- Leslie Catherwood Resident East
- Casey Kane Traffic and Parking Board, Eisenhower West/Landmark/Van Dorn Advisory Group
- Tim Lovain Resident East with Transportation Expertise
- Jody Manor Planning Commission
- Jim Maslanka Resident West
- Melissa McMahon Planning Commission
- Matthew McManus Resident West, DASH Advisory Committee
- John Chapman Council (non-voting)
- Kirk McPike Council (non-voting)



## **Items for Consent**

Agenda Item 9



## **Other Business**

Agenda Item #10



## **Other Business**

- July Meeting
- By-Law Update



# Adjourn Transportation Commission Meeting

Next meeting: September 18, 2024

