

# Mount Vernon Trail


### **Improvements at Pendleton St and Canal Center Plaza**

Alexandria Waterfront Commission - September 19, 2023

## **MVT Improvements** Project Purpose

This project will make it easier and safer for cyclists and pedestrians to use the Mount Vernon Trail at intersections between Pendleton Street and Canal Center Plaza.

Using pavement markings, signs, and other treatments this project will clarify how cyclists, pedestrians, and motorists use each intersection.



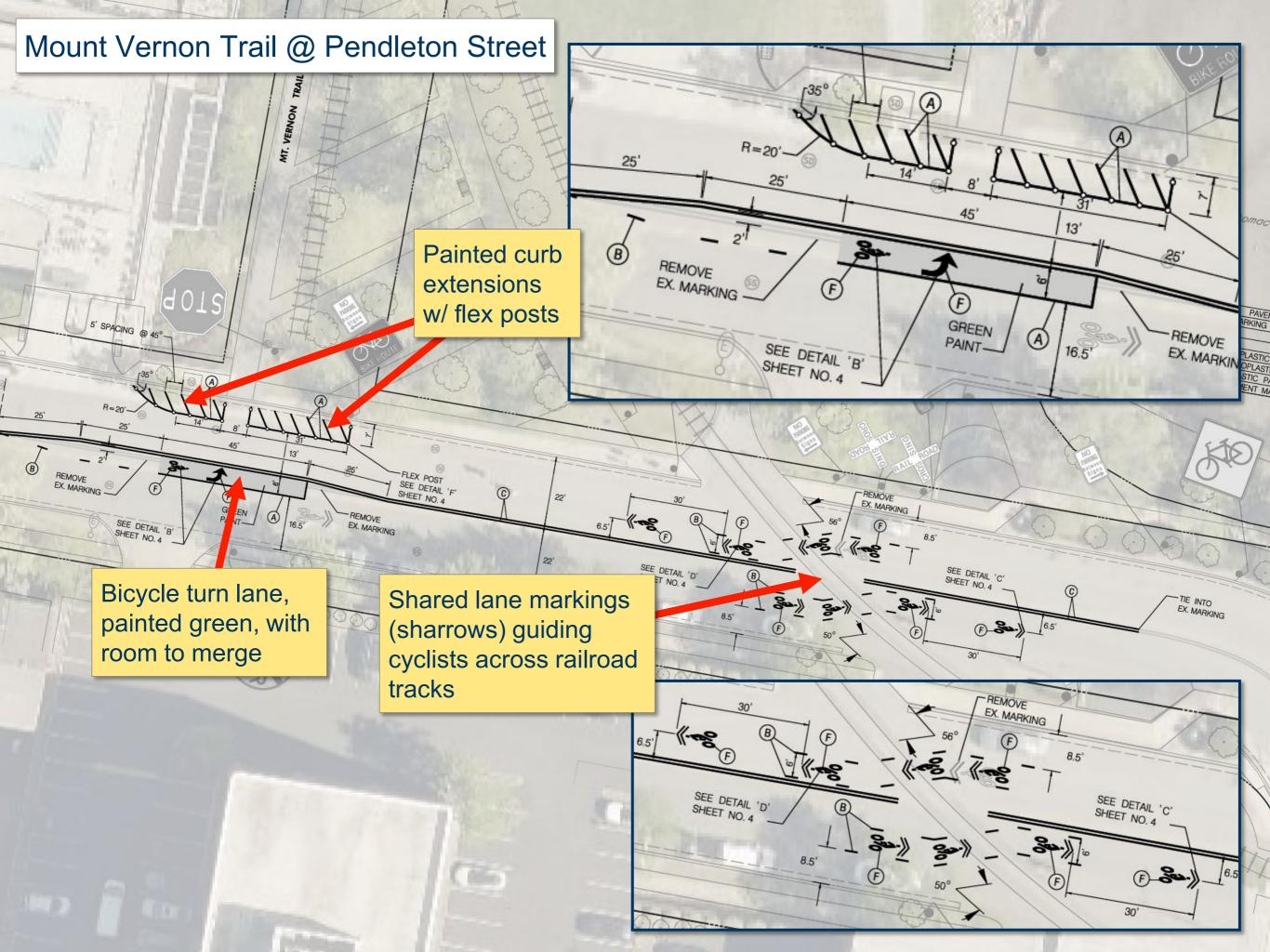
## Location

Improvements will be installed at four locations along the Mount Vernon Trail:

- Pendleton Street
- Madison Street
- Montgomery Street
- Canal Center Plaza

### Process

Design informed by the Union Street Corridor Study (2013) and comments received from the Alexandria Waterfront Commission, Alex311, the Traffic & Parking Board, and more.



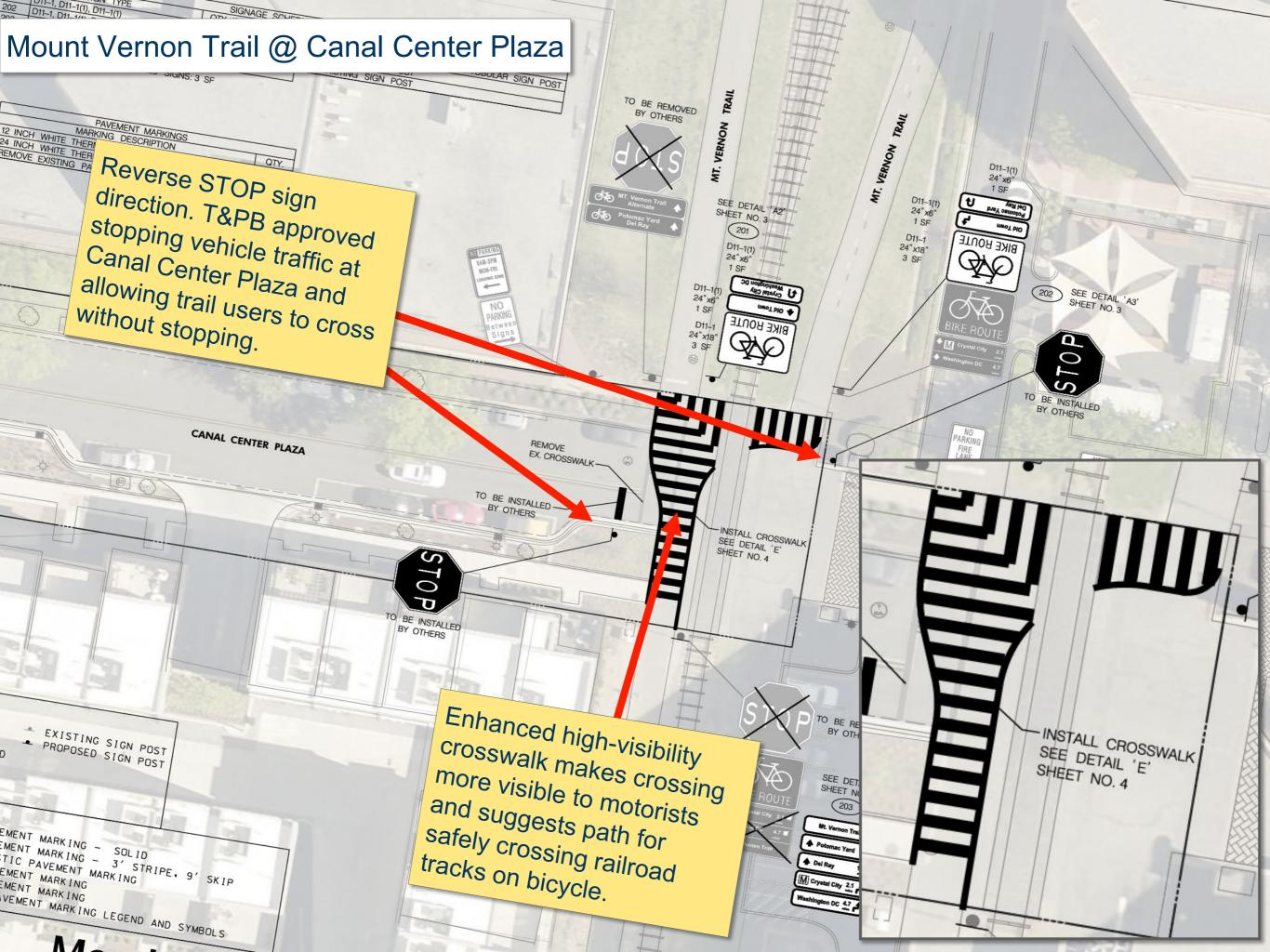
#### Mount Vernon Trail @ Montgomery St

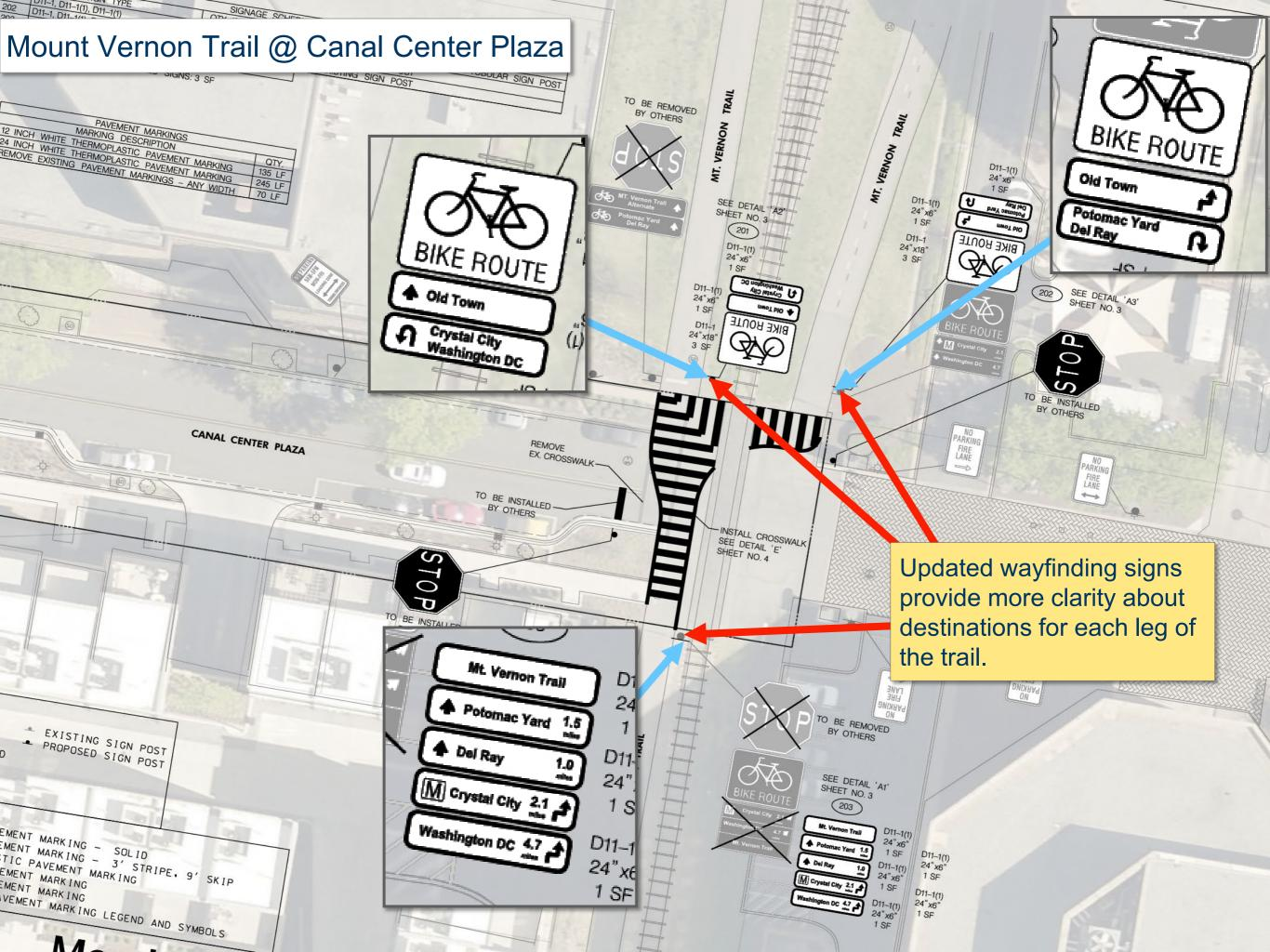


#### Mount Vernon Trail @ Madison St



Reverse STOP sign direction. T&PB approved stopping vehicle traffic at Montgomery St and Madison St and allowing trail users to cross without stopping.







# Next Step

#### Implementation

Implementation will begin along the Mount Vernon Trail at Pendleton Street and Canal Center Plaza in 2023.

Changes to stop signs at Montgomery, Madison, and Canal Center Plaza are expected to be completed this fall.

#### Bryan Hayes Complete Streets Coordinator bryan.hayes@alexandriava.gov