Transportation Commission

April 20, 2022

7PM



Commission Members

- Vacant DASH
- Oscar Gonzalez Citizen East, High School Project
- Casey Kane Traffic and Parking Board, Eisenhower West/ Landmark/Van Dorn Advisory Group
- Jody Manor- Planning Commission
- Bruce Marsh Citizen East, Potomac Yard Metro Implementation Working Group
- Jim Maslanka– Citizen West
- Melissa McMahon Planning Commission
- Matthew McManus Citizen West
- Bill Pugh Environmental Policy Commission, Eisenhower West/ Landmark/Van Dorn Advisory Group
- Kirk McPike Council (non-voting)
- Charles Sumpter on behalf of John Chapman Council (non-voting)



2

Public Comment Period

Agenda Item #1




Public Comment

- For speakers not discussing items related to the public hearings.
- Raise hand or press *9
- Mute or unmute press *6
- 3 minutes per speaker



3 Minute Timer

Announcement will sound automatically when time is up





Transportation Commission Minutes: March 16, 2022

Agenda Item #2



Updates on Fare-free New Dash Network and Consideration of Endorsement of the FY 2023 Transit Development plan (TDP)

Agenda Item #3



New DASH Network Performance Update

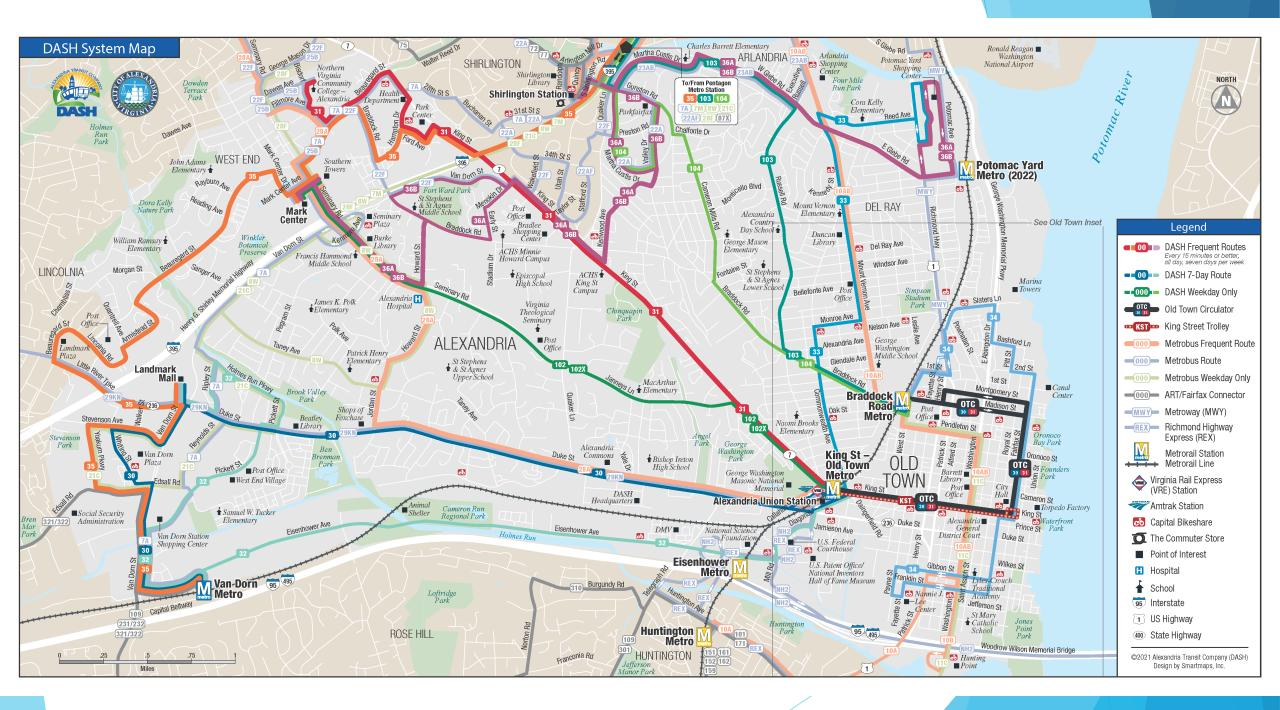
City of Alexandria - Transportation Commission April 20, 2022



NEW NETWORK & FREE FARES

- "New DASH Network" was launched in September 2021 as the first phase of the Alexandria Transit Vision Plan.
- Complete redesign of Alexandria bus network with major changes to both DASH and Metrobus route structures.
- New Route Names (Lines 30-36, 102-104)
- Established a series of "frequent, all-day" bus lines on key transit corridors across the City.
- New network launch coincided with start of 100% fare free operations on all DASH buses.



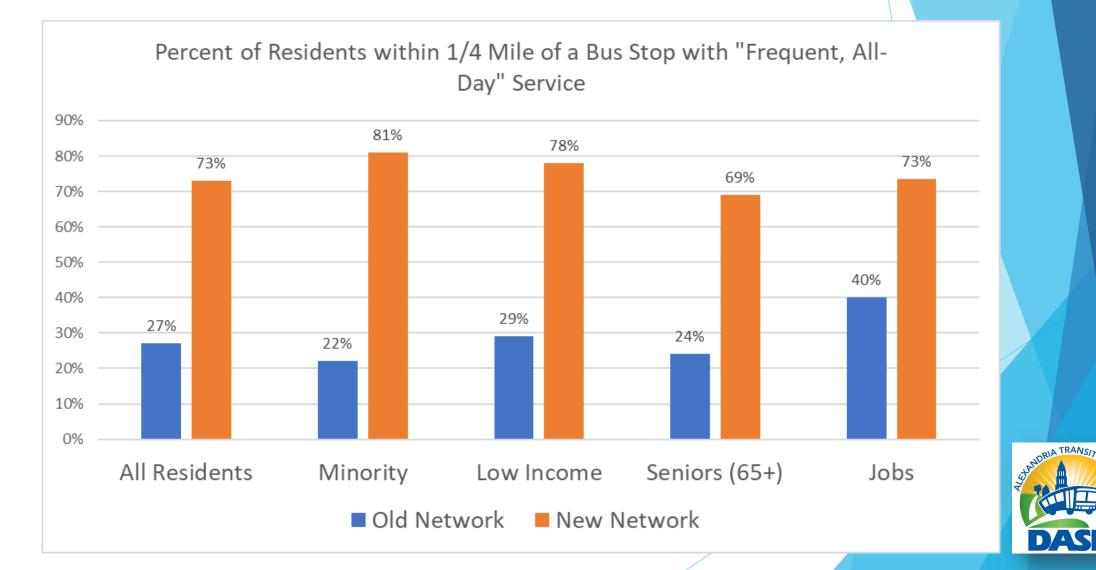


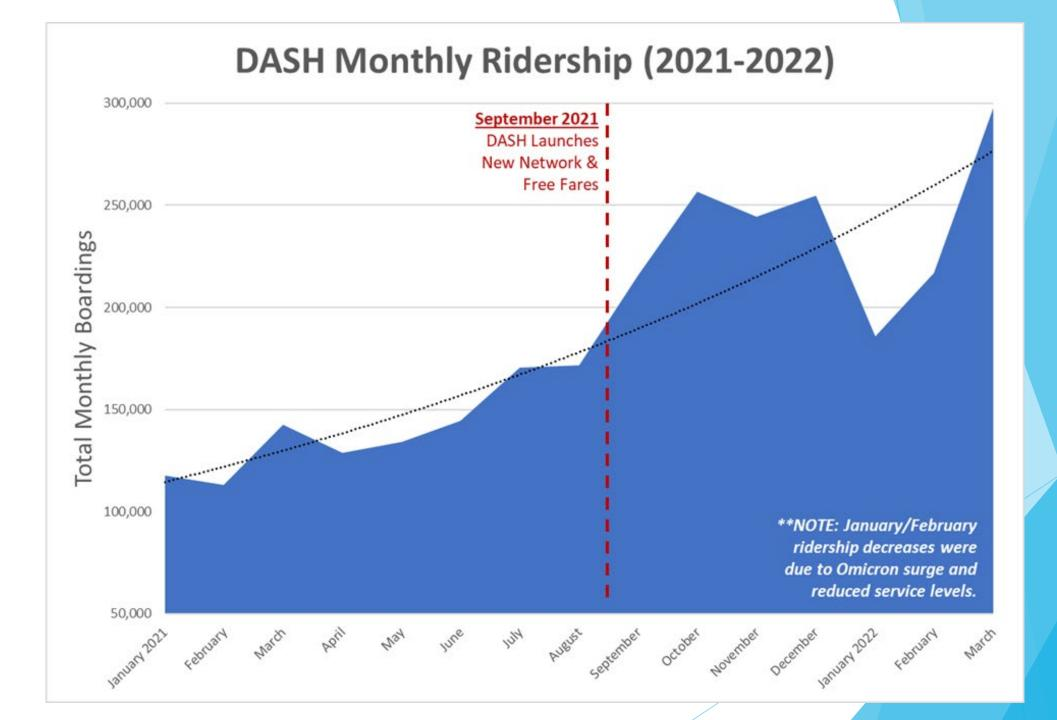
KEY PERFORMANCE METRICS

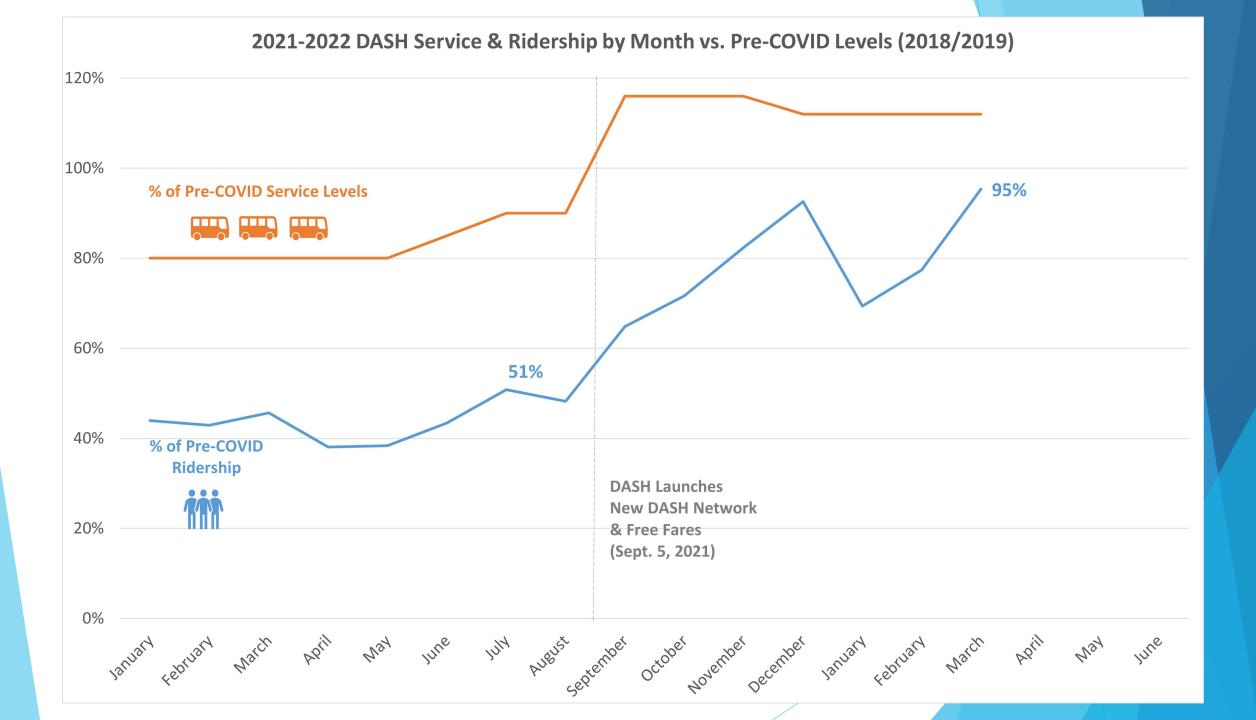
- Service Availability who can use the bus routes?
- **Ridership** how much people are using them?
- On-Time Performance can customers rely on it?
- Customer Feedback what do the riders think?
- Operations Feedback what do the operators think?

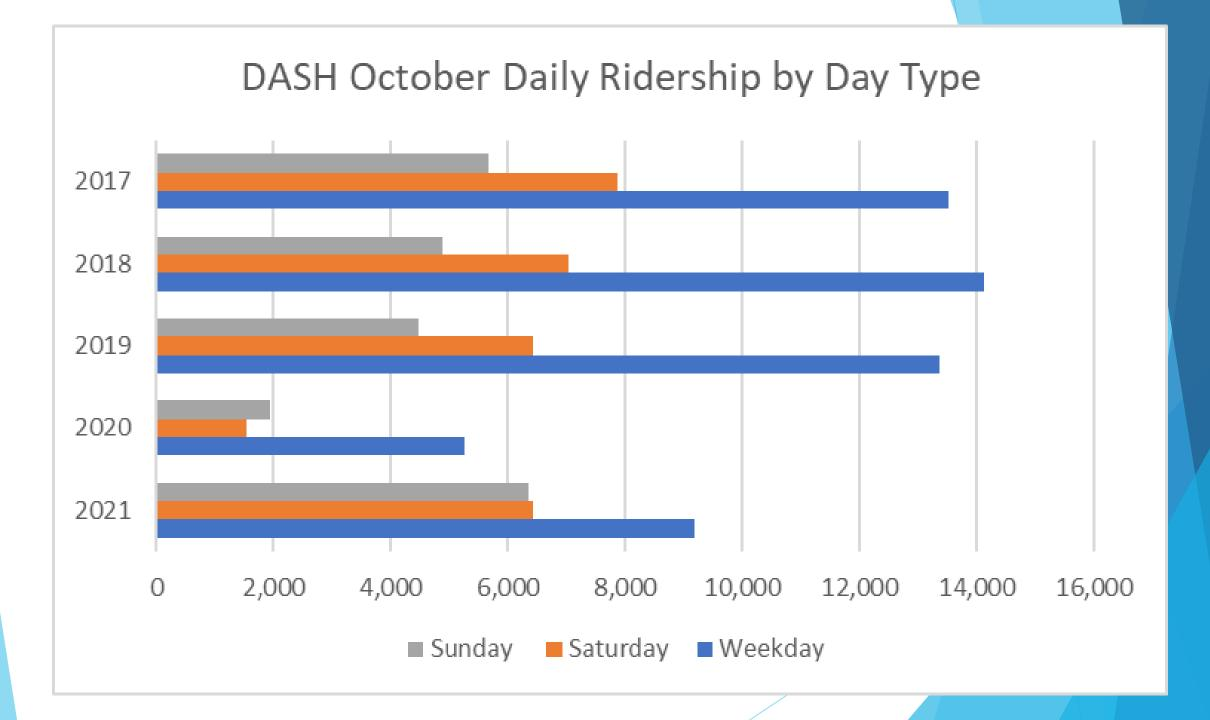


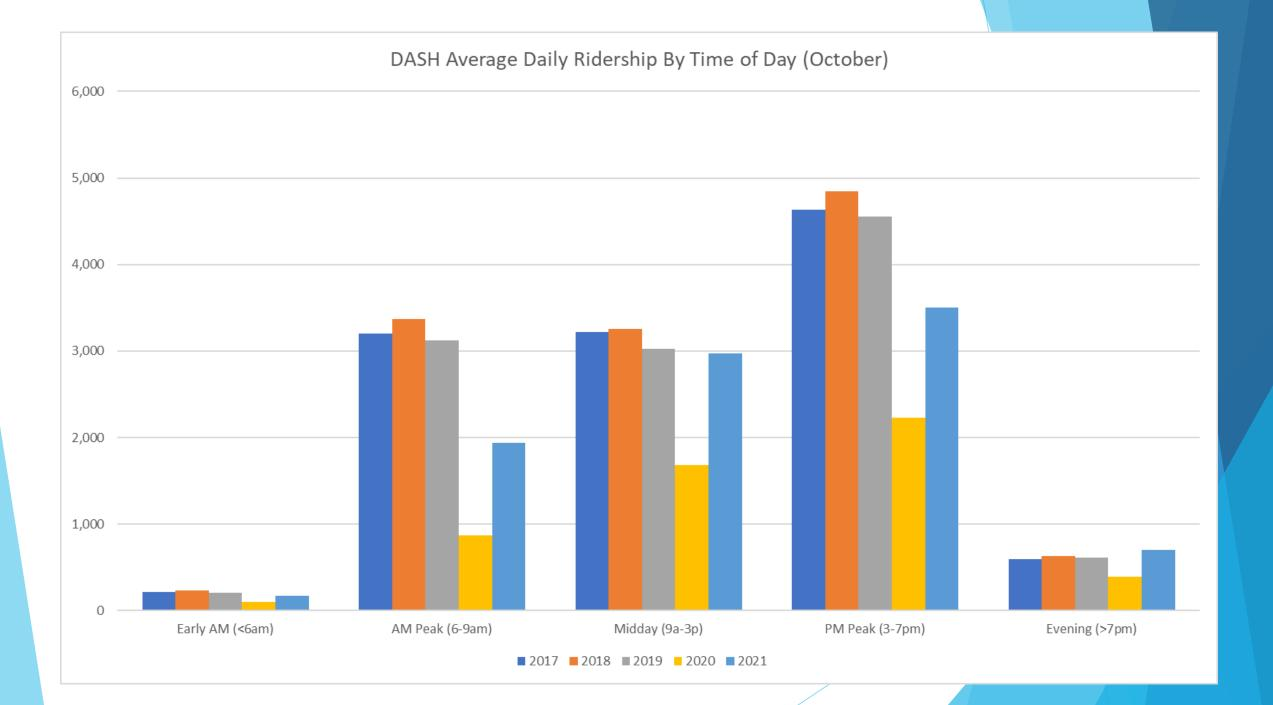
FREQUENT BUS SERVICE AVAILABILITY

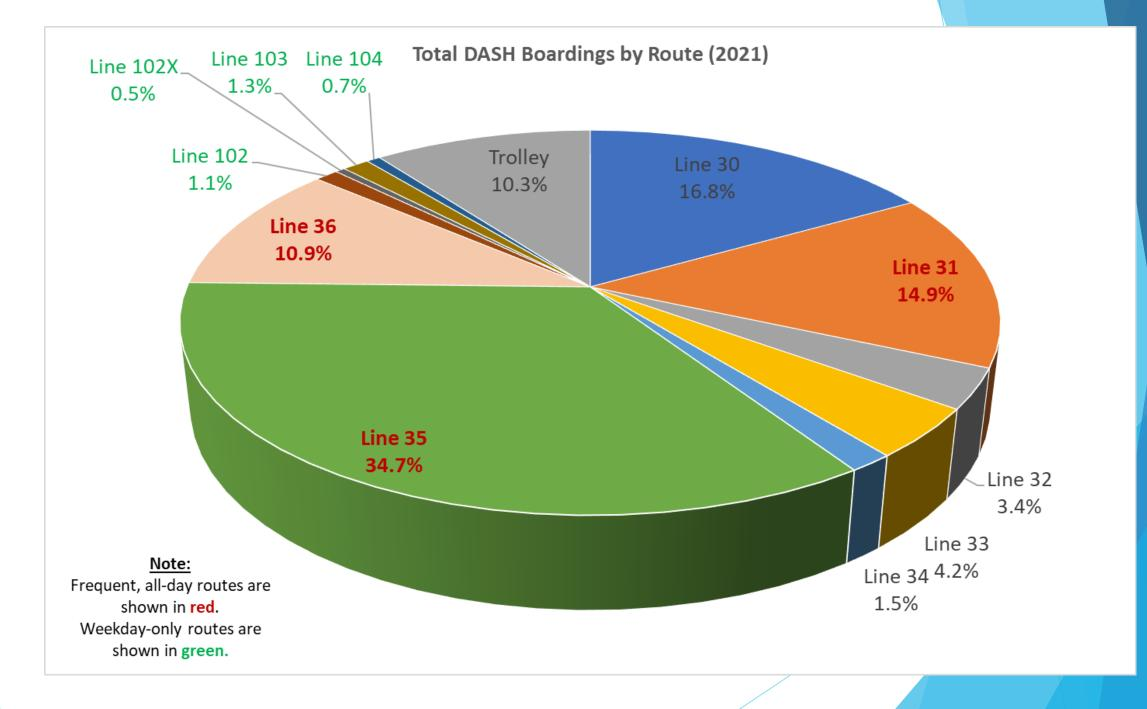










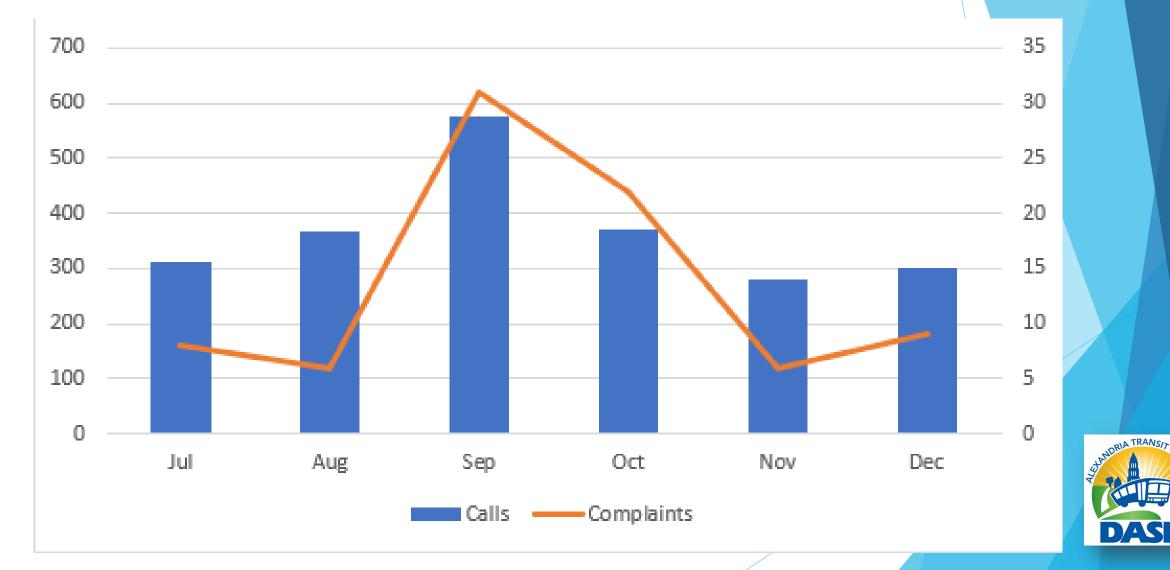


CUSTOMER FEEDBACK

- Significant increase in customer calls in September but returned back to normal in October & November.
- > 90% of inquiries were for trip planning or route numbers.
- Biggest complaints have been regarding several areas where service was reduced or significantly changed (N. Van Dorn Street, Reading/Rayburn Ave, Old Town North)
- Increased number of commendations, particularly regarding free fares and frequent, all-day routes.
- Onboard ridership survey planned for Fall 2022.



CUSTOMER CALLS & COMPLAINTS



OPERATIONS FEEDBACK


- Operators largely supportive of the new network, especially the simplified route structures.
- Free Fares have eliminated a major source of operatorcustomer conflict, but masks continue to be an issue.
- Transition to 24/7 Operations has been biggest challenge for Operations/Maintenance staff.
- Systemwide All-Door Boarding coming soon...



NDN HIGHLIGHTS

- Access to frequent, all-day service has increased dramatically with the New DASH Network launch.
- Ridership increased by 50% in the first four months, but buses still have excess capacity for additional growth.
- Customer feedback has been largely positive, especially after the first month. Lots of support for free fares.
- Operations impacts have been largely positive but some staffing/policy challenges related to 24/7 operations.





ATC FY23 TRANSIT DEVELOPMENT PLAN (TDP)

DASH Advisory Committee Meeting April 6, 2022



WHAT IS THE TDP?

- TDP = Transit Development Plan
- Annual process for DASH service/fare changes

TDP Contents

- System Overview
- Performance Summary
- Service & Fare Change Proposals
- Capital Projects
- Requires public outreach & board approval
- Full FY23 TDP www.dashbus.com/tdp



FY 2023 SERVICE PLAN SUMMARY

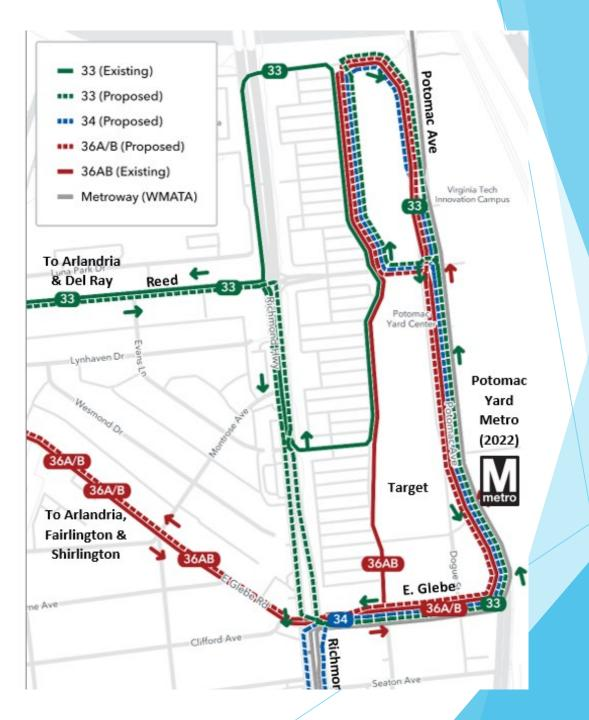
FY23 Service Objectives

- Bus Connections to the new Potomac Yard Metro
- Continued Implementation of 2022 ATV Plan
- Bus Stop Adjustments & Improvements
- Free fares expected to continue through to FY25



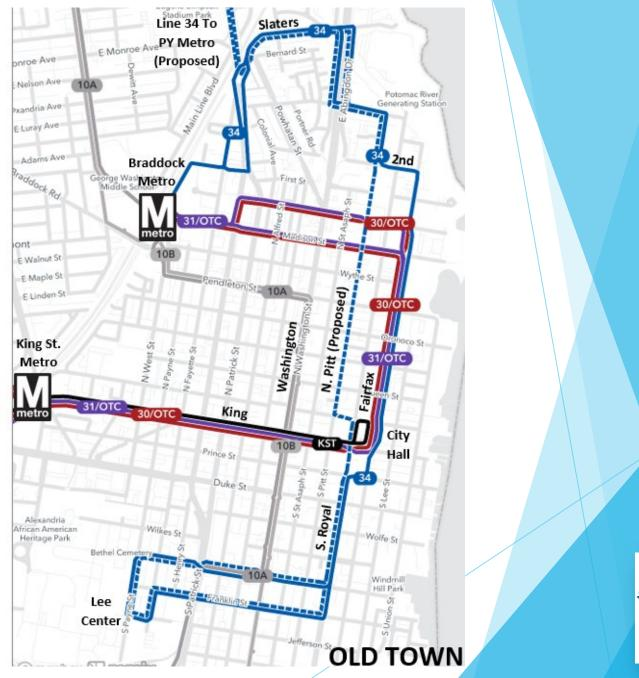


DASH BUS SERVICE TO POTOMAC YARD METRO





PROPOSED LINE 34 ROUTE CHANGE





UNFUNDED ATV IMPROVEMENTS (+\$2.6M)

A. Improved Bus Connectivity from West Alexandria to Old Town (+\$1.9M)

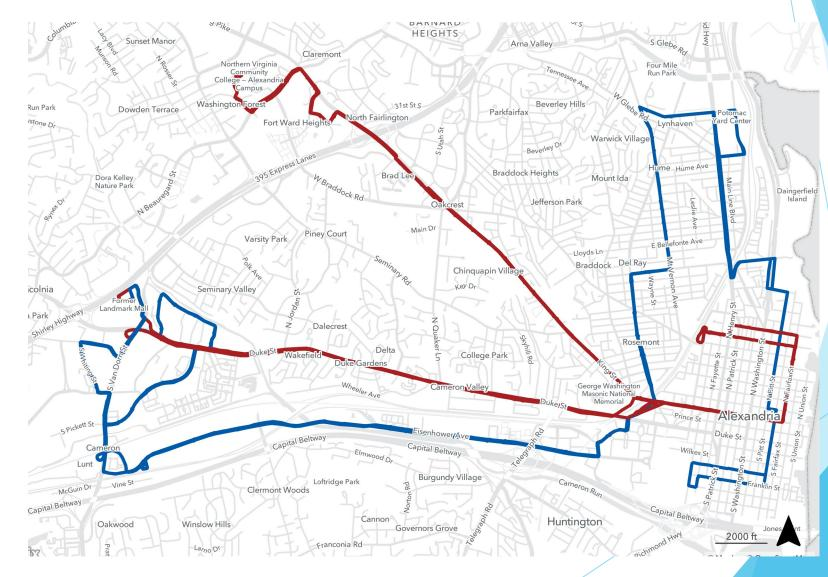
- 1. <u>Line 30</u> extend all peak trips from King St. Metro to Braddock Road for 10minute peak headways in Old Town. Extend all weekend trips from Landmark Mall to Van Dorn Metro to provide 30 minutes service on that segment.
- 2. <u>Line 31</u> extend all off-peak trips from King St. Metro to Braddock Road for 15-minute off-peak headways in Old Town.

B. Weekend Frequency Improvements (+\$700K)

- 3. <u>Line 33</u> increase Sunday service from 60 minutes to 30 minutes.
- 4. <u>Line 34</u> increase Sunday service from 60 minutes to 30 minutes.
- 5. <u>Line 32</u> increase midday, evening and weekend service from every 60 minutes to every 30 minutes.



UNFUNDED ATV IMPROVEMENTS





TDP OUTREACH

- Virtual Meetings & Public Hearing
 - Tuesday (3/22) Community Meeting #1 (5:30 7:00 PM)
 - Thursday (3/31) Community Meeting #2 (7:00 8:30 PM)
 - Wednesday (4/13) Public Hearing at Board Meeting (5:30 PM)
- Onboard, At-Stop & Online Engagement
- TDP Information www.dashbus.com/tdp
- **TDP Public Comment Friday, April 15**th
- Public Comments to City Council on FY23 Budget: <u>https://www.alexandriava.gov/Budget</u>



QUESTIONS + DISCUSSION

Martin Barna Director of Planning & Marketing <u>martin.barna@alexandriava.gov</u>



Alex311 Process and Expectations

Item #4



Common Transportation 311s

- Maintenance Issues
 - Traffic signals
 - Bus stops
 - Parking meter equipment
 - Sidewalk and striping maintenance
 - Missing or damaged signage

• Requests for

- Changes at traffic signals
- Traffic control devices
- Traffic calming devices
- Intersection and corridor reconfigurations
- New sidewalks, crosswalks, or infrastructure
- Changes to signage or striping
- Bus stops amenities
- Bike racks
- Parking regulation changes



Alex311 Case Numbers

96 Cases per Month - on average from 2021, received by Transportation Branch

4 requests per day - on average received by Traffic Operations



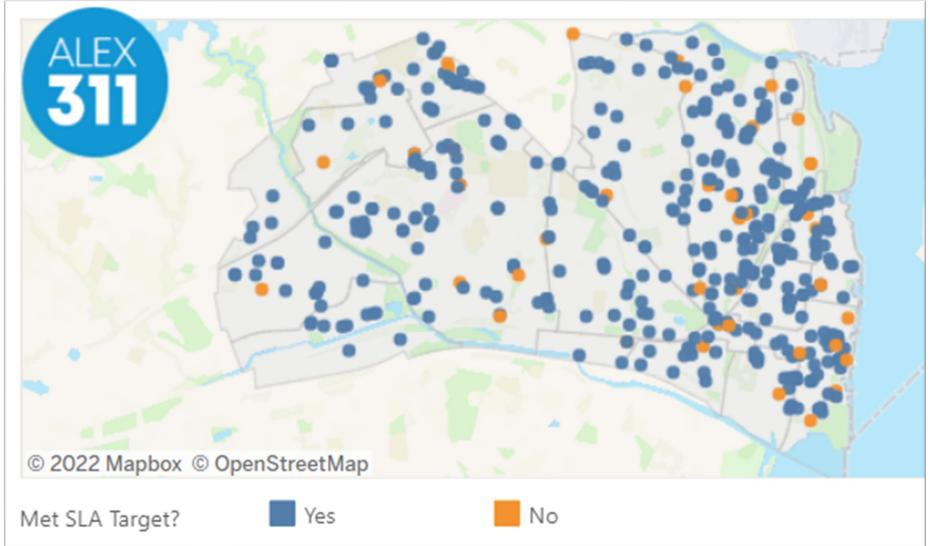
Process

- Staff aim to respond initially to give residents an idea of the timeline
 - Provide determination within service level agreement timeframe
- Address urgent problems or safety issues as soon as possible
- Accountability through responsiveness and adhering to larger plans
 - Being responsive to resident inquiries is extremely important to the City
 - Balance community requests with projects that have been identified in City adopted plans
- Community requests are not distributed equitably across Alexandrians



41

Map of Mobility, Access, and Traffic Safety Cases 2021





Complete Streets Approach

- Community requests collected and assessed annually
 - Feasible
 - Consistent with City policies and guidelines
 - Goal to be equitable and effective
- Staff identify top-scoring requests
 - Program budget
 - Priorities
- Following year's budget and work plan
 - Alongside planned, priority projects from Council adopted plans.



Consistency with Plans and Policies

- Some requests are not consistent with City policies, engineering guidelines, or plans
 - Consider root of the issue

Princeton, NJ. Photo: VHB

• May consider other treatments

Direction to other processes

- May direct customers to other existing processes
- Examples:
 - Residential Permit Parking changes
 - Parking Modification Form
 - Speed cushion/traffic calming requests



Questions & Discussion



46

2022 Long Range Plan Scoring Criteria and Project List

Item #5



47

Scoring

- Discussion at Retreat:
 - **Convert "Livability" into "Sustainability"** to focus on reduction of greenhouse gas emissions and other environmental sustainability issues,
 - Address infrastructure climate resilience needs under "Infrastructure,"
 - Address neighborhood **livability** concerns (that are not addressed by Sustainability) within the other criteria.



2020 Scoring Criteria

• Livability

- What is impact on livability in the affected area?
- What is the impact on livability in Alexandria?
- Connectivity
 - What is the effect on neighborhood connectivity and the City as a whole?
 - What is the effect on regional mobility?
- Land Use
 - How well does project focus investment near existing or proposed population or employment?
 - How well does project focus investment near opportunities for economic development?
- Mode Choice
 - Does the project improve or add multimodality?
 - Does the project encourage non-SOV travel?

- Infrastructure
 - Does the project improve aging infrastructure?
- Operations and Technology
 - Does the project improve system efficiency through an appropriate use of technology?
- Safety
 - What effect will the project have on crash risks and safety?
 - What effect will the project have on perceived personal safety?
- Equity
 - What is the impact of the proposed project on equity?
 - What is the impact of the proposed project on geographic equity?



2022 Proposed Scoring Criteria

- Sustainability
 - What is the impact on environmental sustainability in the affected area?
 - Does the project support environmental sustainability and the reduction of greenhouse gas emissions in Alexandria and the region?
- Connectivity
 - What is the effect on neighborhood connectivity and the City as a whole?
 - What is the effect on regional mobility?
- Land Use, Neighborhood Livability, & Economic Development
 - How well does the project focus investment near existing or proposed population and employment centers?
 - How well does this project address neighborhood livability for current and future residents and workers?
 - How well does project focus investment near opportunities for economic development?
- Mode Choice
 - Does the project improve or add multimodality?
 - Does the project encourage non-SOV travel?

- Infrastructure
 - Does the project improve aging infrastructure?
 - Does the project make Alexandria's transportation infrastructure more resilient to climate change?
- Operations and Technology
 - Does the project improve system efficiency through an appropriate use of technology?
- Safety
 - What effect will the project have on crash risks and safety?
 - What effect will the project have on perceived personal safety?
- Equity
 - What is the impact of the proposed project on equity?
 - What is the impact of the proposed project on geographic equity?



Project and Study List Update

- Removed projects or studies completed, not feasible or that can be funded
- Consolidated similar related projects
- Added new projects or studies that are major, unfunded projects
 - Projects to be paid for by developers are added to a separate table and not scored



2022 Removed Projects (Funded)

- Landmark Mall Transit Hub (2020 Rank #1)
- Interim and Permanent Pedestrian Crossing Improvements on Eisenhower Avenue at Metrorail Station (2020 Rank #5)
- S. Patrick Street Pedestrian Improvements (2020 Rank #7)



2022 Moved Projects

- Removal of Ramp Over Duke Street
 - This is being completed with Landmark/West End Town Center project moved from unfunded project list to developer projects



2022 Adjusted Projects

- I-395 Ramps at Duke Street
 - 2020 project direct access from I-395 ramps to West End Town Center (Landmark),
 - Determined to be infeasible after coordination with VDOT
 - Updated to reflect the newly planned modifications
 - I-395 ramps at Duke Street
 - Facilitate safer and more efficient access to the Landmark site



2022 Removed Studies

- Eisenhower Valley Metro Station Feasibility Study (S-2)
 - Recommended in the 2008 Transportation Master Plan
 - No longer considered in the Eisenhower East or West Small Area Plan updates or the Alexandria Mobility Plan
 - Removed from the studies list



2022 New Studies

• Mt. Vernon Avenue and Glebe Road Corridor Analyses (Arlandria-Chirilagua SAP)

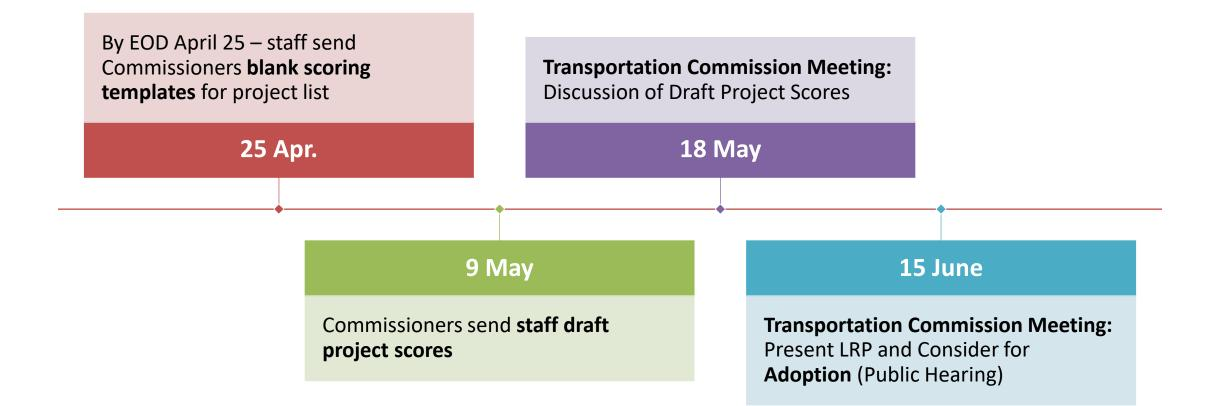


2022 LRP New Projects

• Union Street Pedestrian and Safety Enhancements (Union Street Corridor Study)



Next Steps



LRP Project/Studies List Discussion



59

Recommendation

• That the Transportation Commission approve the proposed updated scoring criteria and updated Project, Developer Project, and Studies lists for the LRP.



Commissioner Updates

Agenda Item #6



61

Commission Members

- Oscar Gonzalez Citizen East, High School Project
- Casey Kane Traffic and Parking Board, Eisenhower West/ Landmark/Van Dorn Advisory Group
- Jody Manor- Planning Commission
- Bruce Marsh Citizen East, Potomac Yard Metro Implementation Working Group
- Jim Maslanka– Citizen West
- Melissa McMahon Planning Commission
- Matthew McManus Citizen West
- Bill Pugh Environmental Policy Commission, Eisenhower West/ Landmark/Van Dorn Advisory Group
- Kirk McPike Council (non-voting)
- Charles Sumpter on behalf of John Chapman Council (non-voting)
- Vacant DASH



Items for Consent

Agenda Item #7



Other Business

- TPB Visualize 2045 Plan Public Comment Opportunity
 - <u>https://visualize2045.org/plan-update/draft-plan/</u>
- 495 Southside Express Lanes Public Meetings



Adjourn Transportation Commission Meeting

Next meeting: May 18, 2022

