# Transportation Commission

May 15, 2024 7PM



#### **Notice**

The May 15, 2024 meeting of the Transportation Commission is being held in the City Council Workroom on the second floor of City Hall (301 King Street, Alexandria, Virginia, 22314) and electronically. Members of the Transportation Commission and staff are participating either inperson or from a remote location through video conference call on Zoom. The meeting can be accessed by the public in-person or via Zoom.



#### **Commission Members**

- Dan Beattie Environmental Policy Commission
- Leslie Catherwood Resident East
- Casey Kane Traffic and Parking Board, Eisenhower West/Landmark/Van Dorn Advisory Group
- Tim Lovain Resident East with Transportation Expertise
- Jody Manor- Planning Commission
- Jim Maslanka Resident West
- Melissa McMahon Planning Commission
- Matthew McManus Resident West, DASH Advisory Committee
- John Chapman Council (non-voting)
- Kirk McPike Council (non-voting)



## **Public Comment Period**




#### **Public Comment**

- For speakers not discussing items related to the public hearings.
- For virtual attendees:
  - Raise hand or press \*9
  - Mute or unmute press \*6
  - 3 minutes per speaker



3 Minute Timer Announcement will sound automatically when time is up





## Transportation Commission Minutes: April 17, 2024




## Discussion Item: Maintenance of Traffic



# Discussion Item: AlexMoves Travel Survey





# Resident Transportation Needs Assessment Survey

2023 Results

May 2024 Transportation Commission



## **Survey Methods**

4,200 households

667 completed surveys (16%)

4% Margin of Error

Results weighted



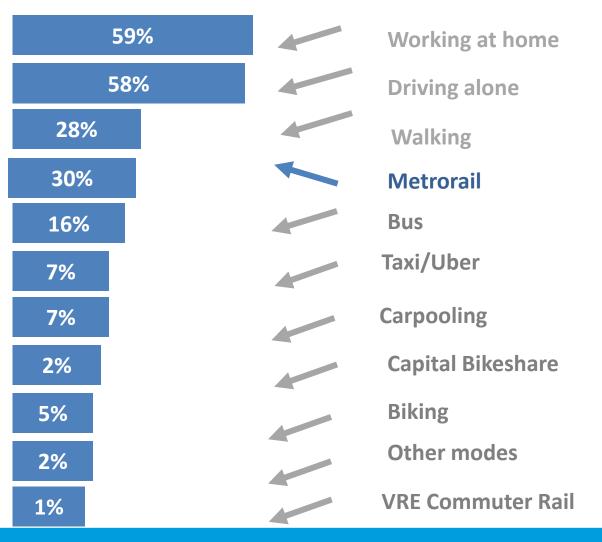


## Modal Share of the Work Commute

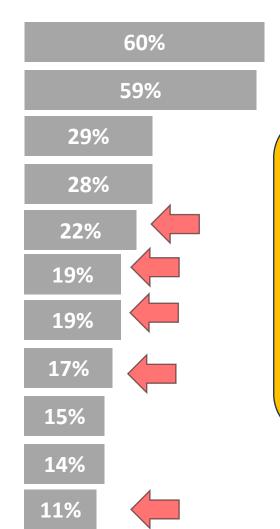


#### Work Commute (Min. 1 Day/Wk)

2023



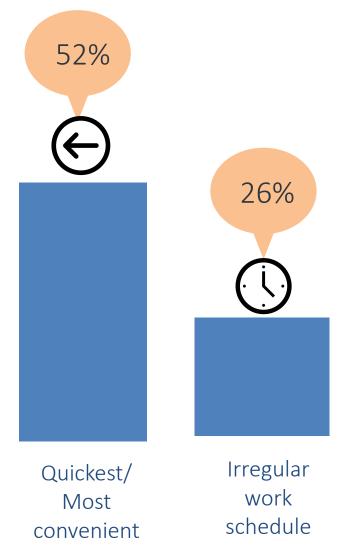
2021



The number of
Alexandrians who
used VRE, Capital
Bikeshare, Bus
Carpooling, and
Uber / Taxi for at
least one work
commute per week
decreased
significantly since
2021



### Main Reasons for Driving to Work





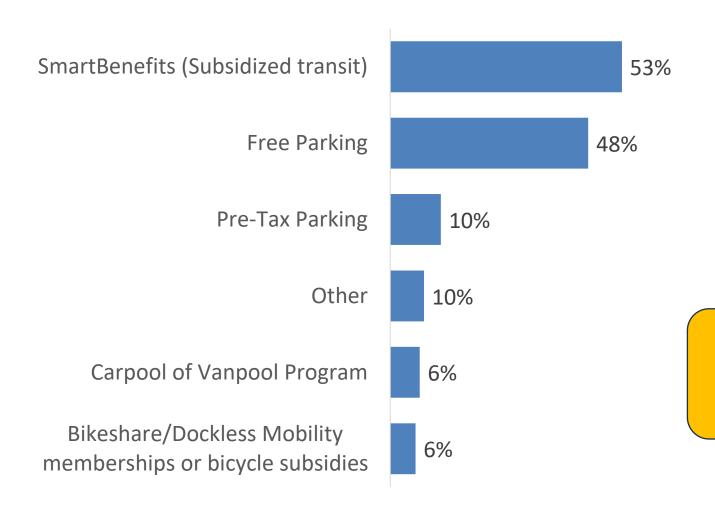


transit stop

Driving is still perceived as the most efficient mode of travel to work



### **Employer-Offered Benefits**

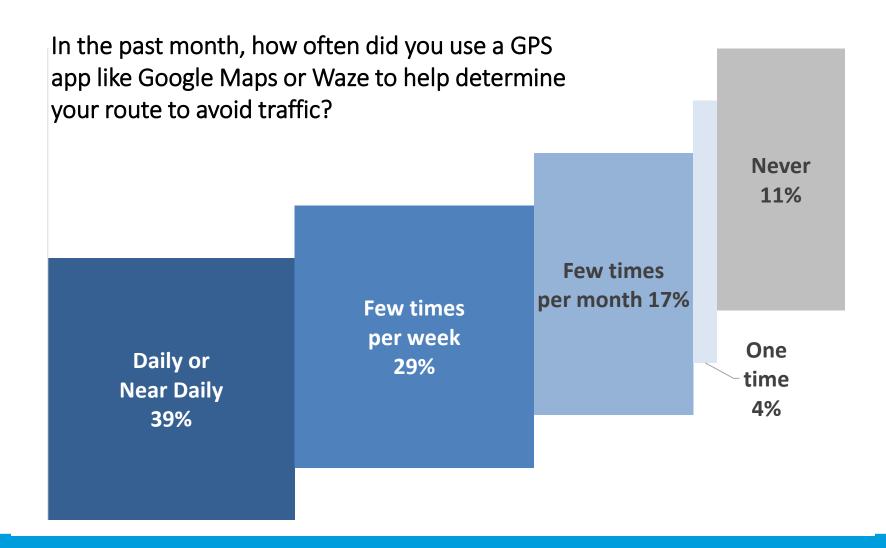


Parking subsidies and
SmartBenefits continue
to be the number one
employer-offered
transit benefit for
Alexandrians.

However, very few respondents receive additional transit benefits from their employer, like a Capital Bikeshare membership.



#### **Traveling Tools to Assist Drivers**

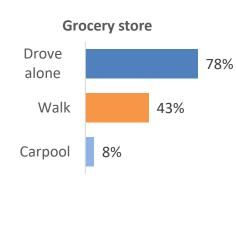






## **Mode Choices for Non-Commute Trips**





10%

9%

13%

Drove

alone

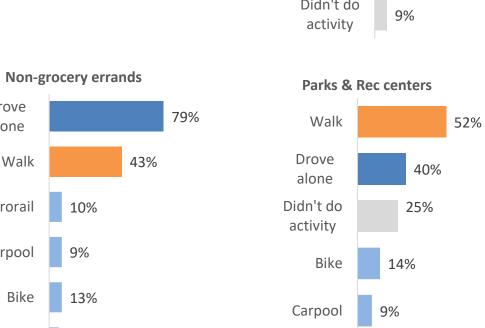
Metrorail

Carpool

Bike

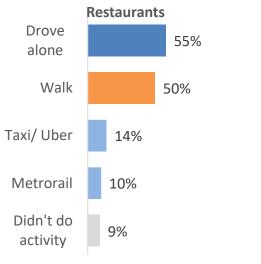
Bus

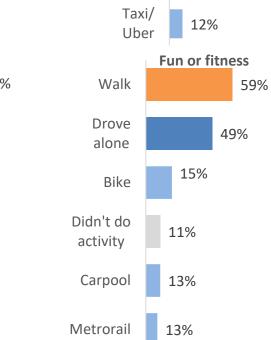
Walk



Metrorail

7%





Drove

alone

Carpool

Didn't do

activity

Metrorail

Walk

Visit friends or family

18%

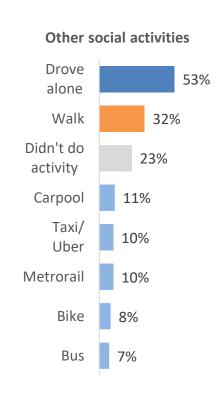
11%

14%

27%

65%

### Noncommute modes







## Active Transportation (Walking and Bicycling)



# 89% \*\*\*

Walk, jog or run for fun or exercise



Bike for fun or exercise



#### Barriers to Walking

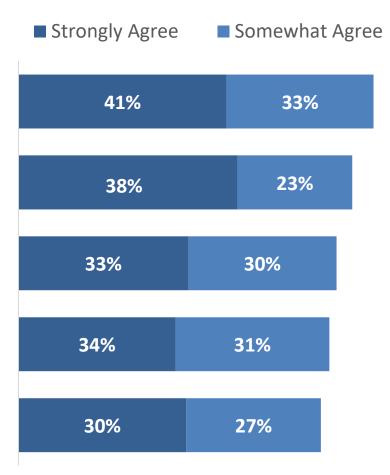
There was more street lighting after dark

There were more off-street walking or multi-use paths/trails

If the sidewalks and paths were in better condition

There were more sidewalks

I felt more safe from traffic while walking



Lighting and access to more off-street paths and trails remain key barriers to walking in Alexandria.

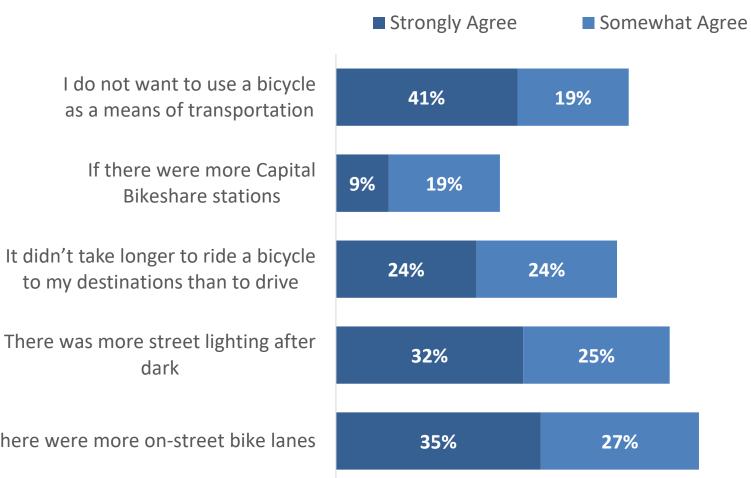


#### Barriers to Biking

I do not want to use a bicycle as a means of transportation If there were more Capital 9% Bikeshare stations It didn't take longer to ride a bicycle to my destinations than to drive

There were more on-street bike lanes

dark



Lighting and access to on-street facilities remain a key barriers to biking in Alexandria





#### **Public Transportation**



#### Barriers to Public Transportation (bus or metro)

My travel time was less than if I used a personal vehicle

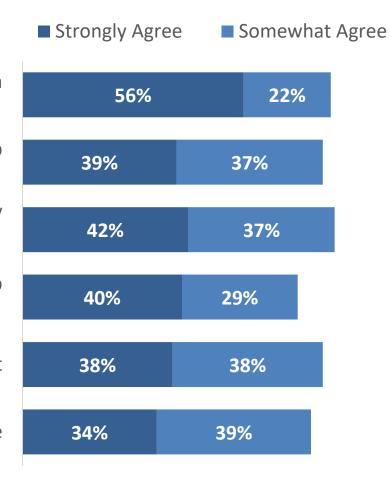
There were routes that stop at my desired destinations

There were more direct routes/ fewer transfers to destinations

There were routes that stop at or near my home


Services were more frequent

Services were more reliable



Approx.
80% of respondents
would use public
transportation if the
routes were "more
direct"

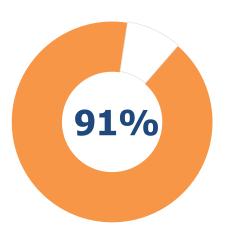


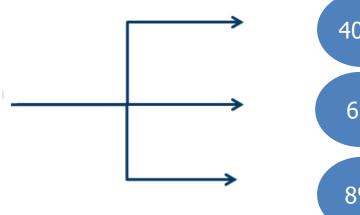


## Factors Influencing Mode Choices

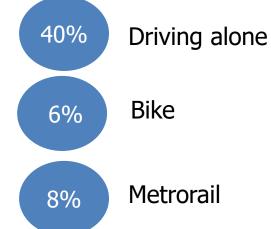


## Households with a passenger vehicle






#### Commuting Modes



#### Commuting Modes



## Households without a passenger vehicle



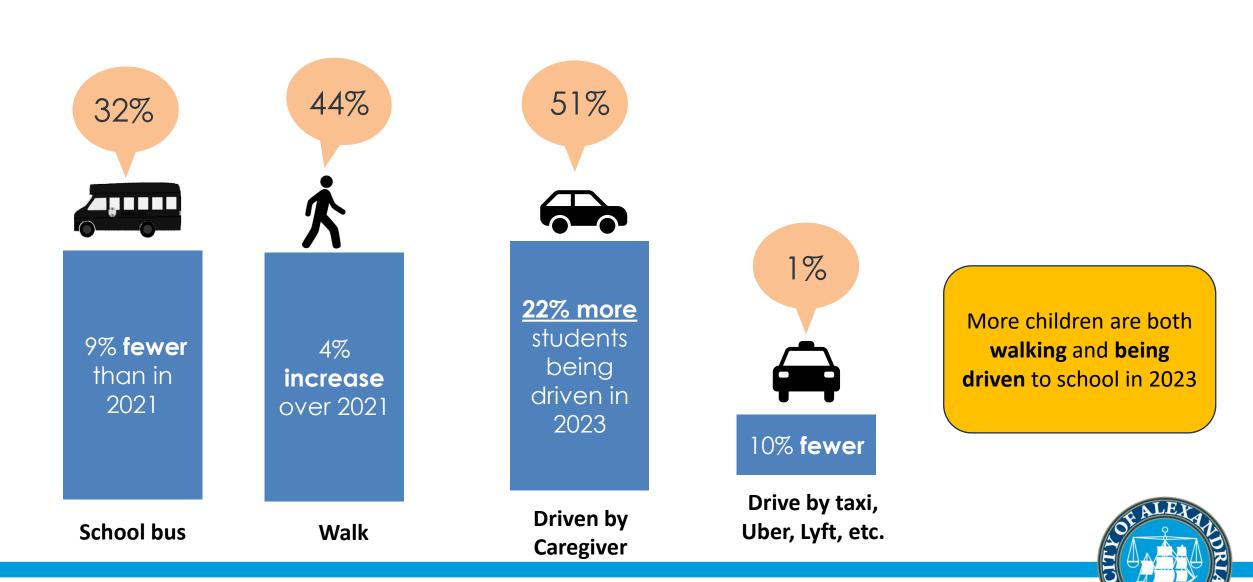




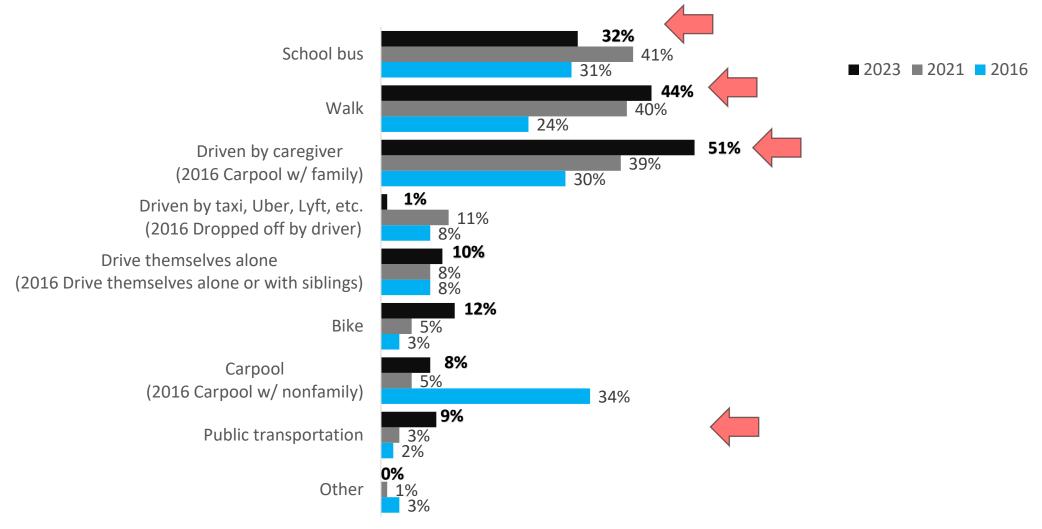
## **Transportation of School-Aged Children**



#### Transportation to School

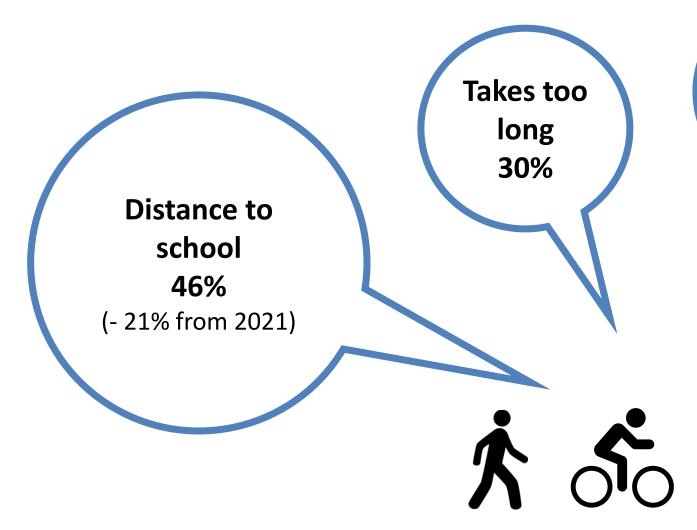


#### Typical Modes of Transportation for Children Traveling to/from School





## Why Drive to School?



Not safe 37% (+8% from 2021)









### **Questions?**



# Draft Long-Range Plan (LRP) Commissioner Scores



## Long Range Transportation Plan (LRP)

**LRP-** *Unconstrained* list of transportation projects, programs and studies

- 1. Project List capital projects which are not funded (prioritized by the Transportation Commission)
- 2. Studies List
- 3. Developer Contingent Project List



33

#### 2024 Schedule

#### **April** Review LRP Process and Projects List

- Introduction at Retreat and Review Scoring Criteria
- Project List Review at Commission Meeting

#### May Discuss draft LRP/Scores

- Receive Commissioner Scores
- Staff Compiles Commissioner and Staff Scores
- Present Draft Ranked List at Public Hearing (May 15)
- Move to bring to June hearing for Adoption

#### June Consider for Adoption

- Present final LRP at Public Hearing



Draft Project Scores Proj. | 2018 | 2020 | 2022 | 2024

	ID.	Rank	Rank			Name	Beattie	od		Lovain	-	Maslanka		McManus	Score	Priority
igh Staff dium Staff priority ff	P-1	3	3	4	1	Upper King Street Multimodal Redesign (Quaker Lane to N. Hampton)	75	Ju	60	72	62	58	60		64.5	1
	P-20	NA	NA	6	2	I-395 Bicycle and Pedestrian Bridge	75		59	72	58	62	60		64.3	2
	P-14	5	6	3	3	Trail projects in the Pedestrian and Bicycle Chapter of the Alexandria Mobility Plan	75		63	70	59	62	55		64.0	2
	P-10	9	14	17	4	Norfolk Southern Rail spur in OTN converted into multi-use path	75		57	68	65	63	56		64.0	1
	P-22	NA	NA	7	5	Safe Routes to Schools Walk Audit Implementation	74		62	72	54	58	63		63.8	1
	P-12	17	12	9		Multimodal Bridge over Norfolk Southern Tracks to Connect Eisenhower Avenue and S. Pickett Street	71		61	68	61	58	60		63.2	3
	P-13	2	2	1		Priority Sidewalk AND BICYCLE projects in the Pedestrian and Bicycle Chapter of the Alexandria Mobility Plan	71		65	71	47	63	60		62.8	1
	P-5	12	4	2	8	Sanger Avenue Bridge	71		64	70	49	61	60		62.5	3
	P-23	NA	NA	14	9	Vision Zero High Crash Intersection Improvements	67		61	72	54	58	63		62.5	1
	P-24 (New)	NA	NA	NA	10	West End Transitway Phase 2	61		60	72	56	60	64		62.2	2
	P-2	10	13	11	11	Commonwealth Avenue nonmotorized bridge	71		59	69	61	53	59		62.0	3
	P-3	11	7	8	12	Madison Street Bike facility	77		60	66	63	49	54		61.5	2
	P-11	15	9	15	13	Connection between Potomac Yard Park to Mount Vernon Trail	73		60	67	58	51	59		61.3	3
	P-21	NA	NA	12	14	Telegraph Road Bicycle & Pedestrian Connection	70		60	67	56	55	58		61.0	3
	P-19	NA	NA	9	15	Union Street Pedestrian and Safety Enhancements	63		58	68	59	58	56		60.3	2
	P-4	14	10	13		Non-motorized bridge over Cameron Run	69		58	68	60	50	54		59.8	2
	P-17	NA	5	5	17	Permanent Pedestrian Crossing Improvements on Eisenhower Avenue at Metrorail Station	71		60	72	43	57	55		59.7	1
	P-24 (New)	NA	NA	NA	18	Duke and Van Dorn - East	72		58	65	47	61	55		59.7	1
	P-24 (New)	NA	NA	NA	19	Eisenhower Pipeline Study Recommendations	76		54	67	43	59	56		59.2	1
	P-16	NA	11	16	20	Interim Bike Facility on Eisenhower Ave	55		60	69	58	51	56		58.2	2
	P-6	18	17	20		S. Van Dorn Intersection Improvements	59		60	67	49	58	52		57.5	3
	P-25 (New)	NA	NA	NA	22	Mill Road	56		61	66	45	57	58		57.2	2
	P-18		19	18	23	I-395 access to West End Town Center	59		48	68	50	62	55		57.0	1
	P-25 (New)		NA	NA	24	Shirlington Circie	62		51	66	43	56	53		55.2	2
	P-8	19	16	21		Edsall Road Connector to Farrington Avenue and South Pickett Street (Farrington connector)	61		55	67	39	51	52		54.2	3
Agend	P-14	n # <sub>5</sub> 5	18	19	26	Commonwealth Ave. Green Street	53		53	66	23	50	56		50.2	3

Leslie

Catherwo Casey

Tim

Jody

Jim

Melissa Matthew

Dan

Tier 1 High priority for Staff Tier 2 Medium priority for Staff Tier 3 Low priority for Staff

Draft

**Average** 

Staff

#### **Discussion**

- Did you have any questions about a project that made you unsure how to score it?
- Do you have any questions about any of the staff tiering?
- Does your individual ranking of any project vary significantly from the group?
  - Do you want to ask questions of why others scored a certain project a certain way?
  - Do you want to change any of your scores?
- Does the prioritization align with larger City goals (equity, sustainability, pandemic recovery, maintaining infrastructure)?

RGININ

### 2022 Scoring Criteria

- Sustainability
  - What is the impact on environmental sustainability in the affected area?
  - Does the project support environmental sustainability and the reduction of greenhouse gas emissions in Alexandria and the region?
- Connectivity
  - What is the effect on neighborhood connectivity and the City as a whole?
  - What is the effect on regional mobility?
- Land Use, Neighborhood Livability, & Economic Development
  - How well does the project focus investment near existing or proposed population and employment centers?
  - How well does this project address neighborhood livability for current and future residents and workers?
  - How well does project focus investment near opportunities for economic development?

- Mode Choice
  - Does the project improve or add multimodality?
  - Does the project encourage non-SOV travel?
- Infrastructure
  - Does the project improve aging infrastructure?
  - Does the project make Alexandria's transportation infrastructure more resilient to climate change?
- Operations and Technology
  - Does the project improve system efficiency through an appropriate use of technology?
- Safety
  - What effect will the project have on crash risks and safety?
  - What effect will the project have on perceived personal safety?
- Equity
  - What is the impact of the proposed project on equity?
  - What is the impact of the proposed project on geographic equity?



## **Next Steps**

By EOD April 25 – staff send Commissioners **blank scoring templates** for project list

22 Apr.

**Transportation Commission Meeting:**Discussion of Droft Project Course

Discussion of Draft Project Scores

**15 May** 

6 May

Commissioners send **draft project scores** 

20 June

**Transportation Commission Meeting:** 

Present LRP

Consider for **Adoption** (Public Hearing)

### LRP Discussion:

- Scoring Criteria
- Projects



#### Recommendation

 That the Transportation Commission approve the proposed updated scoring criteria and updated Project, Developer Project, and Studies lists for the LRP.



## Commissioner Updates



#### **Commission Members**

- Dan Beattie Environmental Policy Commission
- Leslie Catherwood Resident East
- Casey Kane Traffic and Parking Board, Eisenhower West/Landmark/Van Dorn Advisory Group
- Tim Lovain Resident East with Transportation Expertise
- Jody Manor Planning Commission
- Jim Maslanka Resident West
- Melissa McMahon Planning Commission
- Matthew McManus Resident West, DASH Advisory Committee
- John Chapman Council (non-voting)
- Kirk McPike Council (non-voting)



## **Items for Consent**



## Other Business



# Adjourn Transportation Commission Meeting

Next meeting: April 17, 2024

